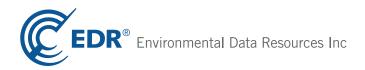
APPENDIX C EDR Radius Map Report

5871 Churchill Way 5871 Churchill Way Juneau, AK 99801

Inquiry Number: 3350501.1s

June 22, 2012

The EDR Radius Map™ Report



440 Wheelers Farms Road Milford, CT 06461 Toll Free: 800.352.0050 www.edrnet.com

TABLE OF CONTENTS

SECTION	PAGE
Executive Summary	ES1
Overview Map.	2
Detail Map.	3
Map Findings Summary	_ 4
Map Findings.	7
Orphan Summary	. 29
Government Records Searched/Data Currency Tracking	GR-1
GEOCHECK ADDENDUM	

GeoCheck - Not Requested

Thank you for your business.
Please contact EDR at 1-800-352-0050
with any questions or comments.

Disclaimer - Copyright and Trademark Notice

This Report contains certain information obtained from a variety of public and other sources reasonably available to Environmental Data Resources, Inc. It cannot be concluded from this Report that coverage information for the target and surrounding properties does not exist from other sources. NO WARRANTY EXPRESSED OR IMPLIED, IS MADE WHATSOEVER IN CONNECTION WITH THIS REPORT. ENVIRONMENTAL DATA RESOURCES, INC. SPECIFICALLY DISCLAIMS THE MAKING OF ANY SUCH WARRANTIES, INCLUDING WITHOUT LIMITATION, MERCHANTABILITY OR FITNESS FOR A PARTICULAR USE OR PURPOSE. ALL RISK IS ASSUMED BY THE USER. IN NO EVENT SHALL ENVIRONMENTAL DATA RESOURCES, INC. BE LIABLE TO ANYONE, WHETHER ARISING OUT OF ERRORS OR OMISSIONS, NEGLIGENCE, ACCIDENT OR ANY OTHER CAUSE, FOR ANY LOSS OF DAMAGE, INCLUDING, WITHOUT LIMITATION, SPECIAL, INCIDENTAL, CONSEQUENTIAL, OR EXEMPLARY DAMAGES. ANY LIABILITY ON THE PART OF ENVIRONMENTAL DATA RESOURCES, INC. IS STRICTLY LIMITED TO A REFUND OF THE AMOUNT PAID FOR THIS REPORT. Purchaser accepts this Report "AS IS". Any analyses, estimates, ratings, environmental risk levels or risk codes provided in this Report are provided for illustrative purposes only, and are not intended to provide, nor should they be interpreted as providing any facts regarding, or prediction or forecast of, any environmental risk for any property. Only a Phase I Environmental Site Assessment performed by an environmental professional can provide information regarding the environmental risk for any property. Additionally, the information provided in this Report is not to be construed as legal advice.

Copyright 2012 by Environmental Data Resources, Inc. All rights reserved. Reproduction in any media or format, in whole or in part, of any report or map of Environmental Data Resources, Inc., or its affiliates, is prohibited without prior written permission.

EDR and its logos (including Sanborn and Sanborn Map) are trademarks of Environmental Data Resources, Inc. or its affiliates. All other trademarks used herein are the property of their respective owners.

A search of available environmental records was conducted by Environmental Data Resources, Inc (EDR). The report was designed to assist parties seeking to meet the search requirements of EPA's Standards and Practices for All Appropriate Inquiries (40 CFR Part 312), the ASTM Standard Practice for Environmental Site Assessments (E 1527-05) or custom requirements developed for the evaluation of environmental risk associated with a parcel of real estate.

TARGET PROPERTY INFORMATION

ADDRESS

5871 CHURCHILL WAY JUNEAU, AK 99801

COORDINATES

Latitude (North): 58.3611000 - 58° 21' 39.96" Longitude (West): 134.4933000 - 134° 29' 35.88"

Universal Tranverse Mercator: Zone 8 UTM X (Meters): 529649.5 UTM Y (Meters): 6468815.5

Elevation: 74 ft. above sea level

USGS TOPOGRAPHIC MAP ASSOCIATED WITH TARGET PROPERTY

Target Property: N/A

Source: USGS 7.5 min quad index

TARGET PROPERTY SEARCH RESULTS

The target property was not listed in any of the databases searched by EDR.

DATABASES WITH NO MAPPED SITES

No mapped sites were found in EDR's search of available ("reasonably ascertainable ") government records either on the target property or within the search radius around the target property for the following databases:

STANDARD ENVIRONMENTAL RECORDS

Federal NPL site list

NPL..... National Priority List

Proposed NPL.....Proposed National Priority List Sites

NPL LIENS..... Federal Superfund Liens

Federal Delisted NPL site list

Delisted NPL..... National Priority List Deletions

Federal CERC	CLIS I	ist
--------------	--------	-----

FEDERAL FACILITY..... Federal Facility Site Information listing

Federal RCRA CORRACTS facilities list

CORRACTS...... Corrective Action Report

Federal RCRA non-CORRACTS TSD facilities list

RCRA-TSDF...... RCRA - Treatment, Storage and Disposal

Federal RCRA generators list

RCRA-LQG RCRA - Large Quantity Generators RCRA-SQG RCRA - Small Quantity Generators

RCRA-CESQG...... RCRA - Conditionally Exempt Small Quantity Generator

Federal institutional controls / engineering controls registries

US ENG CONTROLS...... Engineering Controls Sites List US INST CONTROL...... Sites with Institutional Controls

Federal ERNS list

ERNS..... Emergency Response Notification System

State and tribal landfill and/or solid waste disposal site lists

SWF/LF..... Solid Waste Facilities

State and tribal leaking storage tank lists

INDIAN LUST..... Leaking Underground Storage Tanks on Indian Land

State and tribal registered storage tank lists

AST______Regulated Aboveground Storage Tanks INDIAN UST______Underground Storage Tanks on Indian Land

FEMA UST..... Underground Storage Tank Listing

State and tribal institutional control / engineering control registries

ENG CONTROLS..... Engineering Controls Site Listing INST CONTROL..... Contaminated Sites with Institutional Controls

State and tribal voluntary cleanup sites

INDIAN VCP..... Voluntary Cleanup Priority Listing

State and tribal Brownfields sites

BROWNFIELDS..... Identified and/or Proposed Brownfields Sites

ADDITIONAL ENVIRONMENTAL RECORDS

Local Brownfield lists

US BROWNFIELDS..... A Listing of Brownfields Sites

Local Lists of Landfill / Solid Waste Disposal Sites

ODI..... Open Dump Inventory

DEBRIS REGION 9...... Torres Martinez Reservation Illegal Dump Site Locations

SWRCY..... Recycling Facilities

INDIAN ODI...... Report on the Status of Open Dumps on Indian Lands

Local Lists of Hazardous waste / Contaminated Sites

US CDL..... Clandestine Drug Labs

CDL..... Illegal Drug Manufacturing Sites

US HIST CDL..... National Clandestine Laboratory Register

Local Land Records

LIENS 2..... CERCLA Lien Information

LUCIS.....Land Use Control Information System

Records of Emergency Release Reports

HMIRS..... Hazardous Materials Information Reporting System

SPILLS_____Spills Database

Other Ascertainable Records

CONSENT..... Superfund (CERCLA) Consent Decrees

ROD...... Records Of Decision UMTRA..... Uranium Mill Tailings Sites

MINES..... Mines Master Index File

TRIS...... Toxic Chemical Release Inventory System

TSCA...... Toxic Substances Control Act

Act)/TSCA (Toxic Substances Control Act)

HIST FTTS..... FIFRA/TSCA Tracking System Administrative Case Listing

SSTS..... Section 7 Tracking Systems

ICIS...... Integrated Compliance Information System

UIC Information

DRYCLEANERS..... Drycleaner Facility Listing

NPDES..... Wastewater Discharge Permit Listing

SCRD DRYCLEANERS...... State Coalition for Remediation of Drycleaners Listing

PCB TRANSFORMER...... PCB Transformer Registration Database

COAL ASH EPA..... Coal Combustion Residues Surface Impoundments List

COAL ASH..... Coal Ash Disposal Sites EPA WATCH LIST..... EPA WATCH LIST

EDR PROPRIETARY RECORDS

EDR Proprietary Records

Manufactured Gas Plants..... EDR Proprietary Manufactured Gas Plants

SURROUNDING SITES: SEARCH RESULTS

Surrounding sites were identified in the following databases.

Elevations have been determined from the USGS Digital Elevation Model and should be evaluated on a relative (not an absolute) basis. Relative elevation information between sites of close proximity should be field verified. Sites with an elevation equal to or higher than the target property have been differentiated below from sites with an elevation lower than the target property.

Page numbers and map identification numbers refer to the EDR Radius Map report where detailed data on individual sites can be reviewed.

Sites listed in **bold italics** are in multiple databases.

Unmappable (orphan) sites are not considered in the foregoing analysis.

STANDARD ENVIRONMENTAL RECORDS

Federal CERCLIS NFRAP site List

CERC-NFRAP: Archived sites are sites that have been removed and archived from the inventory of CERCLIS sites. Archived status indicates that, to the best of EPA's knowledge, assessment at a site has been completed and that EPA has determined no further steps will be taken to list this site on the National Priorities List (NPL), unless information indicates this decision was not appropriate or other considerations require a recommendation for listing at a later time. This decision does not necessarily mean that there is no hazard associated with a given site; it only means that, based upon available information, the location is not judged to be a potential NPL site.

A review of the CERC-NFRAP list, as provided by EDR, and dated 12/28/2011 has revealed that there is 1 CERC-NFRAP site within approximately 0.5 miles of the target property.

Lower Elevation	Address	Direction / Distance	Map ID	Page
SECON INC GLACIER HWY	5717 GLACIER HWY	S 1/4 - 1/2 (0.358 mi.)	B4	8

State- and tribal - equivalent CERCLIS

SHWS: State Hazardous Waste Sites. State hazardous waste site records are the states' equivalent to CERCLIS. These sites may or may not already be listed on the federal CERCLIS list. Priority sites planned for cleanup using state funds (state equivalent of Superfund) are identified along with where cleanup will be paid for by potentially responsible parties.

A review of the SHWS list, as provided by EDR, and dated 05/11/2012 has revealed that there are 12 SHWS sites within approximately 1 mile of the target property.

Equal/Higher Elevation	Address	Direction / Distance	Map ID	Page	
LEMON CREEK CORRECTIONAL CENTE	2000 LEMON CREEK ROAD;	E 1/4 - 1/2 (0.391 mi.)	7	14	
Lower Elevation	Address	Direction / Distance	Map ID	Page	
LEMON CREEK CORRECTIONAL CENTE	2000 DAVIS DRIVE	SE 1/8 - 1/4 (0.216 mi.)	А3	8	
JUNEAU READY MIX INCORPORATED	5717 GLACIER HIGHWAY; P	S 1/4 - 1/2 (0.358 mi.)	B5	11	
USR JUNEAU SOIL TREATMENT FACI	1725 ANKA STREET	SE 1/4 - 1/2 (0.365 mi.)	6	12	
HILDRE PORTA SHOP - JUNEAU	5641 GLACIER HWY	S 1/4 - 1/2 (0.410 mi.)	C8	14	
PTI - JUNEAU GLACIER HIGHWAY	5505 GLACIER HIGHWAY	SSE 1/4 - 1/2 (0.448 mi.)	D11	16	
RELIABLE SHEET METAL - JUNEAU	5441 GLACIER HWY	SE 1/4 - 1/2 (0.488 mi.)	E13	18	
CAPITOL DISPOSAL LANDFILL - JU	5600 TONSGARD CT	S 1/2 - 1 (0.518 mi.)	14	20	
R&M ENGINEERING - JUNEAU	6205 ALAWAY AVENUE	SSW 1/2 - 1 (0.573 mi.)	15	22	
CONSTRUCTION MACHINERY INCJ	5295 GLACIER HIGHWAY	SSE 1/2 - 1 (0.646 mi.)	16	24	
LEWIS MOTORS, INCORPORATED	5245 GLACIER HWY;	SSE 1/2 - 1 (0.707 mi.)	17	25	
WILLIAMS EXPRESS STORE #5034 -	6585 GLACIER HIGHWAY	WSW 1/2 - 1 (0.756 mi.)	18	26	

State and tribal leaking storage tank lists

LUST: The Leaking Underground Storage Tank Incident Reports contain an inventory of reported leaking underground storage tank incidents. The data come from the Department of Pollution Control & Ecology's LUST Notice Information.

A review of the LUST list, as provided by EDR, and dated 05/21/2012 has revealed that there are 5 LUST sites within approximately 0.5 miles of the target property.

Equal/Higher Elevation	Address	Direction / Distance	Map ID	Page 14	
LEMON CREEK CORRECTIONAL CENTE Facility Status: Cleanup Complete	2000 LEMON CREEK ROAD;	E 1/4 - 1/2 (0.391 mi.)	7		
Lower Elevation	Address	Direction / Distance	Map ID	Page	
LEMON CREEK CORRECTIONAL CENTE Facility Status: Cleanup Complete	2000 DAVIS DRIVE,	SE 1/8 - 1/4 (0.216 mi.)	A2	7	
HILDRE PORTA SHOP - JUNEAU Facility Status: Cleanup Complete	5641 GLACIER HWY,	S 1/4 - 1/2 (0.410 mi.)	C9	15	
PTI - JUNEAU GLACIER HIGHWAY Facility Status: Cleanup Complete	5505 GLACIER HIGHWAY,	SSE 1/4 - 1/2 (0.448 mi.)	D10	16	
RELIABLE SHEET METAL Facility Status: Cleanup Complete	5441 GLACIER HWY	SE 1/4 - 1/2 (0.488 mi.)	E12	17	

State and tribal registered storage tank lists

UST: The Underground Storage Tank database contains registered USTs. USTs are regulated under Subtitle I of the Resource Conservation and Recovery Act (RCRA). The data come from the Department of Pollution Control & Ecology's RST Owner & Facilities database.

A review of the UST list, as provided by EDR, and dated 05/21/2012 has revealed that there is 1 UST site within approximately 0.25 miles of the target property.

Lower Elevation	Address	Direction / Distance	Map ID	Page
ADOC - LEMON CREEK CORRECTIONA	2000 DAVIS DR	SE 1/8 - 1/4 (0.215 mi.)	A1	7

State and tribal voluntary cleanup sites

VCP: The Alaska Cleanup Program Inventory database.

A review of the VCP list, as provided by EDR, and dated 06/04/2012 has revealed that there is 1 VCP site within approximately 0.5 miles of the target property.

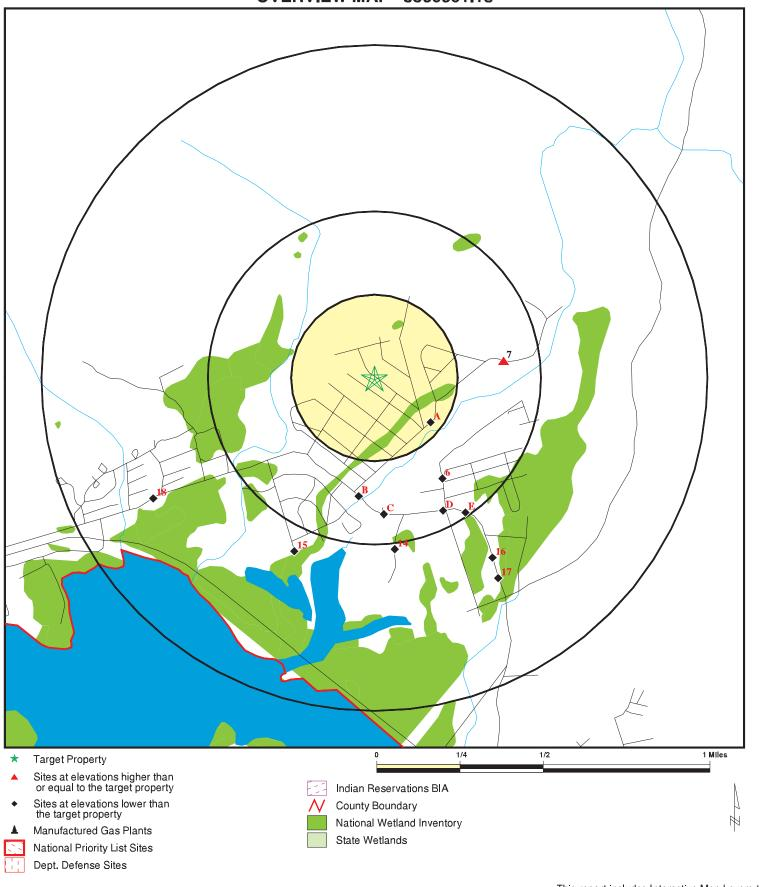
Lower Elevation	Address	Direction / Distance	Map ID	Page
PTI - JUNEAU GLACIER HIGHWAY	5505 GLACIER HIGHWAY	SSE 1/4 - 1/2 (0.448 mi.)	D11	16

Due to poor or inadequate address information, the following sites were not mapped. Count: 65 records.

Site Name	Database(s)
RESIDENCE - 9209 & 9211 SHARON STR	SHWS
CBJ - FLEET MAINTENANCE	SHWS
CBJ - LEMON CREEK LIFT STATION	SHWS
AT&T ALASCOM WHEELER CREEK REPEATE	SHWS
LEMON CREEK POLICE STATION	SHWS, VCP
CBJ - WELL FIELD IN LAST CHANCE BA	SHWS
CAPITAL SCHOOL UST GENERAL TANK #2 USFS DUCK CREEK ADMINISTRATION	SHWS SHWS
NETS BUILDING	
CBJ - WEST JUNEAU LIFT STATION	SHWS, INST CONTROL SHWS
EAGLECREST MAINTENANCE SHOP	SHWS
HOBART BAY LOGGING CAMP	SHWS
ENGINEERS CUTOFF RV PARK	SHWS
AERO SERVICES INCORPORATED	SHWS
CBJ - EAGLECREST SKI AREA	SHWS
CBJ - SOUTH FRANKLIN ST LIFT STATI	SHWS, INST CONTROL
ADOT&PF JUNEAU EQUIPMENT YARD	SHWS
CBJ VALLEY COURT LIFT STATION	SHWS, INST CONTROL
11 MILE COMMUNICATIONS SITE	SHWS
ALASKA LAUNDRY AND CLEANERS - JUNE	SHWS
CBJ TWIN LAKES UTILITY STATION	SHWS
AUKE BAY HARBOR - JUNEAU	SHWS
GAS N GO - JUNEAU	SHWS
THANE BUNKER FUEL TANKS	SHWS
HOLLAND AMERICA WESTOURS	SHWS
WINGS AIRCARGO BUILDING	SHWS
DELTA AIR CARGO	SHWS
LEMON CREEK STOCKPILE	SHWS
FAA - LENA POINT RCAG FACILITY	SHWS
AEL&P - SNETTISHAM POWERHOUSE	SHWS
SOA LEGISLATIVE FINANCE BUILDING	SHWS
SKATEBOARD PARK	SHWS, INST CONTROL, VCP
CBJ OUTER DRIVE UTILITY STATION	SHWS
PERSEVERANCE MILL	SHWS
JUNEAU DAIRIES DISTRICT, INCORPORA	SHWS
MENDENHALL WW TREATMENT PLANT	SHWS
CBJ - PUBLIC WORKS UTILITIES DIVIS	SHWS, INST CONTROL
CBJ JUNEAU AIRPORT MAINTENANCE FAC	SHWS, INST CONTROL
AEL& P TAKU INLET EAST TERMINAL SN	SHWS
WARD AIR	SHWS
USDA FS TONGASS NF: DUCK CREEK ADM	CERCLIS
THANE MINE DUMP	CERCLIS, FINDS
JUNEAU LDFL	CERC-NFRAP
JUNEAU, CITY & BOROUGH OF - THANE	SWF/LF
GREENS CREEK, HECLA, ADMIRALTY ISL	SWF/LF
CBJ - LEMON CREEK LIFT STATION	LUST
WEST JUNEAU LIFT STATION	LUST, UST
11 MILE COMMUNICATIONS SITE	LUST
JUNEAU READY MIX INCORPORATED	LUST, UST
CBJ TWIN LAKES UTILITY STATION	LUST
AUKE BAY HARBOR - JUNEAU	LUST
CBJ - PUBLIC WORKS UTILITIES DIVIS	LUST
LAWSON CREEK LIFT STATION	UST
TWIN LAKES LIFT STATION	UST
AUKE BAY HARBOR WASTE OIL	UST
LEMON CREEK A LIFT STATION	UST
COEUR ALASKA INC KENSINGTON GOLD M	RCRA-LQG
AEL&P SNETTISHAM POWER PLANT	RCRA-NonGen
1899 ALEX HOLDEN WAY	HMIRS

AURORA HARBOR 1600 HARBOR WAY F FL ERNS HARBOR WAY ERNS HARRIS HARBOR FINGER 4 SLIP 40 160 ERNS HARRIS HARBOR ON HARBOR WAY ERNS UNKNOWN SHEEN 1400 HARBOR WAY ERNS JUNEAU READY MIX, INC. MINES

OVERVIEW MAP - 3350501.1s



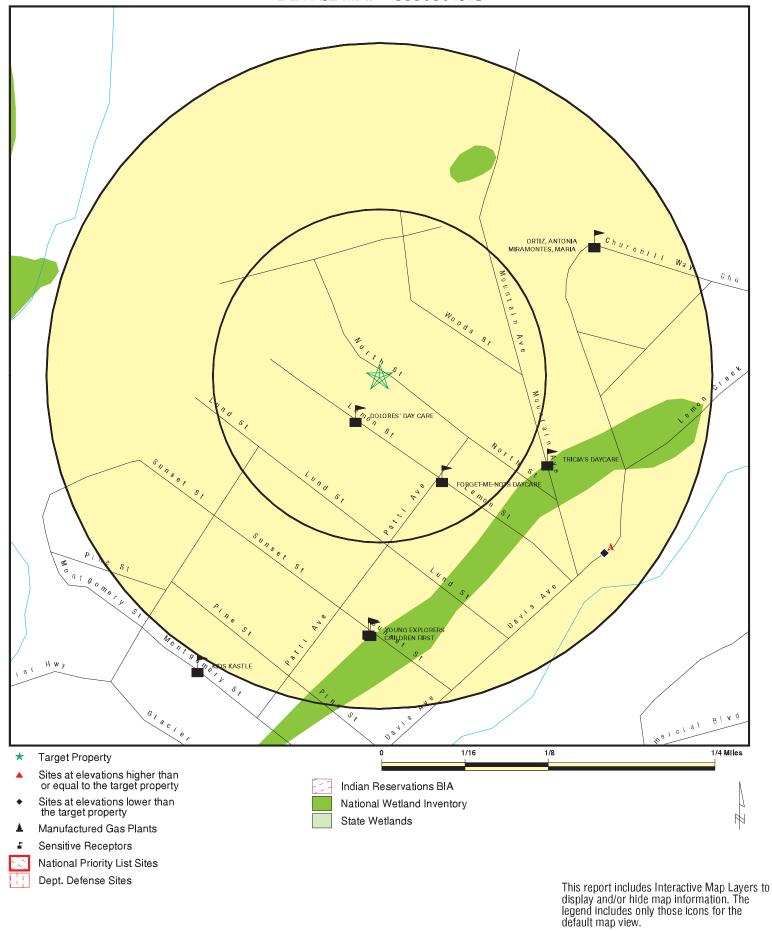
This report includes Interactive Map Layers to display and/or hide map information. The legend includes only those icons for the default map view.

SITE NAME: 5871 Churchill Way
ADDRESS: 5871 Churchill Way
Juneau AK 99801

CLIENT: Nortech Environmental Engineering
CONTACT: Tara Richards
INQUIRY#: 3350501.1s

LAT/LONG: 58.3611 / 134.4933 DATE: June 22, 2012 11:46 am

DETAIL MAP - 3350501.1s



SITE NAME: 5871 Churchill Way
ADDRESS: 5871 Churchill Way
Juneau AK 99801
LAT/LONG: 58.3611 / 134.4933

CLIENT: Nortech Environmental Engineering
CONTACT: Tara Richards
INQUIRY #: 3350501.1s
DATE: June 22, 2012 11:46 am

MAP FINDINGS SUMMARY

Database	Search Distance (Miles)	Target Property	< 1/8	1/8 - 1/4	1/4 - 1/2	1/2 - 1	> 1	Total Plotted	
STANDARD ENVIRONMENT	STANDARD ENVIRONMENTAL RECORDS								
Federal NPL site list									
NPL Proposed NPL NPL LIENS	1.000 1.000 TP		0 0 NR	0 0 NR	0 0 NR	0 0 NR	NR NR NR	0 0 0	
Federal Delisted NPL site	e list								
Delisted NPL	1.000		0	0	0	0	NR	0	
Federal CERCLIS list									
CERCLIS FEDERAL FACILITY	0.500 1.000		0 0	0 0	0 0	NR 0	NR NR	0 0	
Federal CERCLIS NFRAF	site List								
CERC-NFRAP	0.500		0	0	1	NR	NR	1	
Federal RCRA CORRACTS facilities list									
CORRACTS	1.000		0	0	0	0	NR	0	
Federal RCRA non-CORI	RACTS TSD f	acilities list							
RCRA-TSDF	0.500		0	0	0	NR	NR	0	
Federal RCRA generator	s list								
RCRA-LQG RCRA-SQG RCRA-CESQG	0.250 0.250 0.250		0 0 0	0 0 0	NR NR NR	NR NR NR	NR NR NR	0 0 0	
Federal institutional contents reg									
US ENG CONTROLS US INST CONTROL	0.500 0.500		0 0	0 0	0 0	NR NR	NR NR	0 0	
Federal ERNS list									
ERNS	TP		NR	NR	NR	NR	NR	0	
State- and tribal - equival	lent CERCLIS	3							
SHWS	1.000		0	1	6	5	NR	12	
State and tribal landfill and/or solid waste disposal site lists									
SWF/LF	0.500		0	0	0	NR	NR	0	
State and tribal leaking s	torage tank l	ists							
LUST INDIAN LUST	0.500 0.500		0 0	1 0	4 0	NR NR	NR NR	5 0	
State and tribal registere	d storage tar	ık lists							
UST	0.250		0	1	NR	NR	NR	1	

MAP FINDINGS SUMMARY

Database	Search Distance (Miles)	Target Property	< 1/8	1/8 - 1/4	1/4 - 1/2	1/2 - 1	> 1	Total Plotted
AST INDIAN UST FEMA UST	0.250 0.250 0.250		0 0 0	0 0 0	NR NR NR	NR NR NR	NR NR NR	0 0 0
State and tribal institution control / engineering con								
ENG CONTROLS INST CONTROL	0.500 0.500		0 0	0 0	0 0	NR NR	NR NR	0 0
State and tribal voluntary	cleanup sites	;						
VCP INDIAN VCP	0.500 0.500		0 0	0 0	1 0	NR NR	NR NR	1 0
State and tribal Brownfield	lds sites							
BROWNFIELDS	0.500		0	0	0	NR	NR	0
ADDITIONAL ENVIRONMENT	TAL RECORDS							
Local Brownfield lists	0.500		0	0	0	ND	ND	•
US BROWNFIELDS	0.500		0	0	0	NR	NR	0
Local Lists of Landfill / So Waste Disposal Sites	olia							
ODI DEBRIS REGION 9 SWRCY INDIAN ODI	0.500 0.500 0.500 0.500		0 0 0	0 0 0 0	0 0 0 0	NR NR NR NR	NR NR NR NR	0 0 0
Local Lists of Hazardous Contaminated Sites	waste /							
US CDL CDL US HIST CDL	TP TP TP		NR NR NR	NR NR NR	NR NR NR	NR NR NR	NR NR NR	0 0 0
Local Land Records								
LIENS 2 LUCIS	TP 0.500		NR 0	NR 0	NR 0	NR NR	NR NR	0 0
Records of Emergency R	elease Report	's						
HMIRS SPILLS	TP TP		NR NR	NR NR	NR NR	NR NR	NR NR	0 0
Other Ascertainable Reco	ords							
RCRA-NonGen DOT OPS DOD FUDS CONSENT ROD UMTRA	0.250 TP 1.000 1.000 1.000 1.000 0.500		0 NR 0 0 0 0	0 NR 0 0 0 0	NR NR 0 0 0 0	NR NR 0 0 0 NR	NR NR NR NR NR NR	0 0 0 0 0 0

MAP FINDINGS SUMMARY

Database	Search Distance (Miles)	Target Property	< 1/8	1/8 - 1/4	1/4 - 1/2	1/2 - 1	> 1	Total Plotted
MINES	0.250		0	0	NR	NR	NR	0
TRIS	TP		NR	NR	NR	NR	NR	0
TSCA	TP		NR	NR	NR	NR	NR	0
FTTS	TP		NR	NR	NR	NR	NR	0
HIST FTTS	TP		NR	NR	NR	NR	NR	0
SSTS	TP		NR	NR	NR	NR	NR	0
ICIS	TP		NR	NR	NR	NR	NR	0
PADS	TP		NR	NR	NR	NR	NR	0
MLTS	TP		NR	NR	NR	NR	NR	0
RADINFO	TP		NR	NR	NR	NR	NR	0
FINDS	TP		NR	NR	NR	NR	NR	0
RAATS	TP		NR	NR	NR	NR	NR	0
UIC	TP		NR	NR	NR	NR	NR	0
DRYCLEANERS	0.250		0	0	NR	NR	NR	0
NPDES	TP		NR	NR	NR	NR	NR	0
AIRS	TP		NR	NR	NR	NR	NR	0
INDIAN RESERV	1.000		0	0	0	0	NR	0
SCRD DRYCLEANERS	0.500		0	0	0	NR	NR	0
PCB TRANSFORMER	TP		NR	NR	NR	NR	NR	0
COAL ASH EPA	0.500		0	0	0	NR	NR	0
COAL ASH	0.500		0	0	0	NR	NR	0
EPA WATCH LIST	TP		NR	NR	NR	NR	NR	0
COAL ASH DOE	TP		NR	NR	NR	NR	NR	0
2020 CORRECTIVE ACTION			0	0	NR	NR	NR	0
FINANCIAL ASSURANCE	TP		NR	NR	NR	NR	NR	0
EDR PROPRIETARY RECOR	DS							
EDR Proprietary Records	;							
Manufactured Gas Plants	1.000		0	0	0	0	NR	0

NOTES:

TP = Target Property

NR = Not Requested at this Search Distance

Sites may be listed in more than one database

Direction Distance

Elevation Site Database(s) EPA ID Number

A1 ADOC - LEMON CREEK CORRECTIONAL CENTER UST U004115915
SE 2000 DAVIS DR N/A

1/8-1/4 JUNEAU, AK 99802

0.215 mi.

1135 ft. Site 1 of 3 in cluster A

Relative: Lower UST:

Facility ID: 2555

Facility Type: State Government Owner ID: 1047

Actual: O

Owner Name: Alaska Department of Corrections

Owner Address: Facilities Management Office 550 W 7th Ave Ste 601

Owner City, St, Zip: Anchorage, AK 99501

Tank ID:

Tank Status: Permanently Out of Use

Tack Capacity: 1000
Tank Product: Diesel
Installed Date: 01/01/1984
Regulated Tank: Yes

Tank ID:

Tank Status: Permanently Out of Use

Tack Capacity: 700
Tank Product: Gasoline
Installed Date: 01/01/1983
Regulated Tank: Yes

Tank ID:

Tank Status: Permanently Out of Use

Tack Capacity: 10000
Tank Product: Diesel
Installed Date: 01/01/1984
Regulated Tank: Yes

A2 LEMON CREEK CORRECTIONAL CENTER

SE 2000 DAVIS DRIVE,

1/8-1/4 JUNEAU, AK

0.216 mi.

1139 ft. Site 2 of 3 in cluster A

Relative:

Actual:

LUST:

Lower

Facility Status: Cleanup Complete Record Key: 2000110007301

60 ft. Release Date:

Owner: Alaska Department of Corrections - Palmer Release Date: 05/08/2001

File ID: 1513.26.055

Lat/Lon: 58.362530999999997 -134.484329

Comments: This site may be tied to an old '93 Reckey that is still open. Event

id 1989.

LUST S108941728

N/A

EDR ID Number

Direction Distance

Distance Elevation Site EDR ID Number

EDR ID Number

EPA ID Number

A3 LEMON CREEK CORRECTIONAL CENTER SHWS \$109255529

2000 DAVIS DRIVE

1/8-1/4 JUNEAU, AK 99801

0.216 mi.

SE

1139 ft. Site 3 of 3 in cluster A

Relative: SHWS:

Lower File Number: 1513.26.055

Staff: Not Assigned - Contact Evonne Reese at 907-465-5229

Actual: Facility Status: Cleanup Complete
60 ft. Land Owner: Alaska Department

Land Owner: Alaska Department of Corrections - Palmer

Latitude: 58.362531 Longitude: -134.484329

Problem: This site may be tied to an old 93 Reckey that is still open. Event

id 1989.

Actions:

Action Date: 08/30/1999

Action: Site Added to Database

DEC Staff: Not Assigned, *
Action Description: Not reported

Action Date: 02/10/2000

Action: Leaking Underground Storage Tank Cleanup Initiated - Petroleum

DEC Staff: Basye, Colin

Action Description: 10 Cubic yards of soil hauled by USR in Juneau for thermal

remediation. USR is RP for this soil, under terms of their operating

permit.

Action Date: 05/08/2001

Action: Site Closure Approved

DEC Staff: Basye, Colin

Action Description: NFA issued for this site spill number by DEC (Basye)

 B4
 SECON INC GLACIER HWY
 CERC-NFRAP
 1000130981

 South
 5717 GLACIER HWY
 RCRA-NonGen
 AKD097246789

1/4-1/2 JUNEAU, AK 99801

0.358 mi.
1890 ft. Site 1 of 2 in cluster B FINDS

Relative: CERC-NFRAP:

Lower Site ID: 1000043

Federal Facility: Not a Federal Facility

Actual: NPL Status: Not on the NPL

36 ft. Non NPL Status: NFRAP-Site does not qualify for the NPL based on existing information

CERCLIS-NFRAP Assessment History:

Action: DISCOVERY
Date Started: Not reported
Date Completed: 05/16/1985
Priority Level: Not reported

Action: ARCHIVE SITE
Date Started: Not reported
Date Completed: 12/30/1987
Priority Level: Not reported

Action: PRELIMINARY ASSESSMENT

Date Started: 12/29/1987

FTTS

N/A

Direction Distance

Elevation Site Database(s) EPA ID Number

SECON INC GLACIER HWY (Continued)

1000130981

EDR ID Number

Date Completed: 12/30/1987

Priority Level: NFRAP-Site does not qualify for the NPL based on existing information

RCRA-NonGen:

Date form received by agency: 02/14/1994

Facility name: SECON INC GLACIER HWY
Facility address: 5717 GLACIER HWY

JUNEAU, AK 99801

EPA ID: AKD097246789

Mailing address: ANKA ST

JUNEAU, AK 99801
Contact: GORDON CRAWLEY
Contact address: 1725 ANKA ST

JUNEAU, AK 99801

Contact country: US

Contact telephone: (907) 780-5145 Contact email: Not reported

EPA Region: 10
Land type: Private
Classification: Non-Generator

Description: Handler: Non-Generators do not presently generate hazardous waste

Owner/Operator Summary:

Owner/operator name: GORDON CRAWLEY & JIM ELIASON

Owner/operator address: 1725 ANKA ST JUNEAU, AK 99801

Owner/operator country: Not reported
Owner/operator telephone: (907) 780-5145

Legal status: Private
Owner/Operator Type: Owner
Owner/Op start date: Not reported
Owner/Op end date: Not reported

Handler Activities Summary:

U.S. importer of hazardous waste: No Mixed waste (haz. and radioactive): No Recycler of hazardous waste: No Transporter of hazardous waste: No Treater, storer or disposer of HW: No Underground injection activity: No On-site burner exemption: No Furnace exemption: No Used oil fuel burner: Yes Used oil processor: No User oil refiner: No Used oil fuel marketer to burner: No Used oil Specification marketer: No Used oil transfer facility: No Used oil transporter: No

Hazardous Waste Summary:

Waste code: NONE Waste name: None

Direction Distance Elevation

ation Site Database(s) EPA ID Number

SECON INC GLACIER HWY (Continued)

1000130981

EDR ID Number

Facility Has Received Notices of Violations:

Regulation violated: Not reported

Area of violation: Generators - General

Date violation determined: 12/22/1988
Date achieved compliance: 01/10/1991
Violation lead agency: State

Enforcement action: Not reported Enforcement action date: Not reported Enf. disposition status: Not reported Enf. disp. status date: Not reported Enforcement lead agency: Not reported Proposed penalty amount: Not reported Not reported Final penalty amount: Paid penalty amount: Not reported

Evaluation Action Summary:

Evaluation date: 12/22/1988

Evaluation: COMPLIANCE EVALUATION INSPECTION ON-SITE

Area of violation: Generators - General

Date achieved compliance: 01/10/1991 Evaluation lead agency: State

FTTS:

Case Number: Not reported Docket Number: 1085-07-21-2615

Complaint Issue Date: 11/05/85
Abatement Amount: 0.0000
Proposed Penalty: 3500.0000
Final Assessment: 350.0000
Final Order Date: 11/27/85
Close Date: / /

Violations(s): PCB, Inspect

PCB, Label or Marking

PCB, Failure to Maintain Records

PCB, Failure to Report

HIST FTTS:

Case Number: Not reported 1085-07-21-2615 Docket Number: 11/05/1985 Complaint Issue Date: Abatement Amount: 0.0000 Proposed Penalty: 3500.0000 Final Assessment: 350.0000 Final Order Date: 11/27/1985 Close Date: / /

Violations(s): PCB, Inspect

PCB, Label or Marking

PCB, Failure to Maintain Records

PCB, Failure to Report

FINDS:

Registry ID: 110003042760

Direction Distance

Elevation Site Database(s) EPA ID Number

SECON INC GLACIER HWY (Continued)

1000130981

EDR ID Number

Environmental Interest/Information System

RCRAInfo is a national information system that supports the Resource Conservation and Recovery Act (RCRA) program through the tracking of events and activities related to facilities that generate, transport, and treat, store, or dispose of hazardous waste. RCRAInfo allows RCRA program staff to track the notification, permit, compliance, and corrective action activities required under RCRA.

ICIS (Integrated Compliance Information System) is the Integrated Compliance Information System and provides a database that, when complete, will contain integrated Enforcement and Compliance information across most of EPA's programs. The vision for ICIS is to replace EPA's independent databases that contain Enforcement data with a single repository for that information. Currently, ICIS contains all Federal Administrative and Judicial enforcement actions. This information is maintained in ICIS by EPA in the Regional offices and it Headquarters. A future release of ICIS will replace the Permit Compliance System (PCS) which supports the NPDES and will integrate that information with Federal actions already in the system. ICIS also has the capability to track other activities occurring in the Region that support Compliance and Enforcement programs. These include; Incident Tracking, Compliance Assistance, and Compliance Monitoring.

B5 JUNEAU READY MIX INCORPORATED SHWS \$109256451
South 5717 GLACIER HIGHWAY; POB 020270 N/A

1/4-1/2 JUNEAU, AK 99801

0.358 mi.

1890 ft. Site 2 of 2 in cluster B

Relative: SHWS:

Lower File Number: 1513.26.008

Staff: No Longer Assigned - 9074655390

Actual: Facility Status: Cleanup Complete
36 ft. Land Owner: Juneau Ready Mix Inc.

Latitude: 58.301941 Longitude: -134.419678

Problem: Farnell was last staff assigned.

Actions:

Action Date: 03/03/1992

Action: Site Added to Database

DEC Staff: Not Assigned, *
Action Description: Not reported

Action Date: 03/04/1992

Action: Update or Other Action

DEC Staff: Not Assigned, *

Action Description: NOR; Release occured on or before 3/4/92.

Action Date: 01/05/1993

Action: Underground Storage Tank Site Characterization or Assessment

DEC Staff: Not Assigned, *

Action Description: SA1R; Two UST's removed, sampling revealed maximum 2400ppm

gasoline, 4500ppm diesel, and 45,000ppb total xylenes.

Action Date: 01/05/1993

Action: Leaking Underground Storage Tank Corrective Action Underway

Direction Distance

EDR ID Number Elevation Site **EPA ID Number** Database(s)

JUNEAU READY MIX INCORPORATED (Continued)

S109256451

DEC Staff: Not Assigned, *

Action Description: CAPR; Contaminated soil run through asphalt batch plant, no residual

contamination in UST pit. Cleanup concluded.

Action Date: 10/04/1994

Leaking Underground Storage Tank Cleanup Initiated - Petroleum Action:

DEC Staff: Not Assigned, '

Action Description: LCAU; 255cy oily soil excavated and processed in asphalt batch plant.

: LCAU date changed DB conversion

Action Date: 10/05/1994

Site Closure Approved Action: DEC Staff: Not Assigned,

CLOS; :CLOS Date changed DB conversion Action Description:

USR JUNEAU SOIL TREATMENT FACILITY

SHWS S106425064 N/A

SE **1725 ANKA STREET** 1/4-1/2 **JUNEAU, AK 99801**

0.365 mi. 1925 ft.

SHWS: Relative:

File Number: 1513.38.052 Lower

Staff: Bill Janes - 9074655208 Facility Status: Cleanup Complete

Actual: 56 ft. Land Owner: Channel Construction, Incorporated

> Latitude: 58.358212 Longitude: -134.492210

Problem: Site contaminated with petroleum from handling practices during soi

treatment operation over a four year period. United Soil Recycling

filed for chapter 11 bankruptcy fall 2003.

Actions:

Action Date: 01/02/2004

Site Added to Database Action: DEC Staff: No Longer Assigned,

USR filed chapter 11 fall 2003. The remaining stockpiled soil and the Action Description:

facility yard is now being treated as a contaminated site. Characterization was completed last fall before site listing.

Action Date: 03/10/2004

Update or Other Action Action:

DEC Staff: Janes, Bill

Action Description: 12 drums of sorbent pads illegally dumped on-site by unknown

person(s) approximately this date.

Action Date: 03/12/2004

Cleanup Level(s) Approved Action:

DEC Staff: Janes, Bill

Action Description: Method 1, Level A per the cleanup levels set in the approved USR

operations plan. These cleanup levels are being maintained for

consistency even though USR is no longer involved. Method 2 migration

to GW for secondary contamination.

Action Date: 03/12/2004

Action: Cleanup Plan Approved

DEC Staff: Janes, Bill

Direction Distance

Elevation Site Database(s) EPA ID Number

USR JUNEAU SOIL TREATMENT FACILITY (Continued)

S106425064

EDR ID Number

Action Description: Enzyme Technologies is the cleanup contractor.

Action Date: 03/12/2004

Action: Update or Other Action

DEC Staff: Janes, Bill

Action Description: Contractor will be on-site conducting cleanup and constructing

biocells through next week.

Action Date: 05/05/2004

Action: Update or Other Action

DEC Staff: Janes, Bill

Action Description: Sampling results show cleanup levels have been met for the A, B and C

cells. Additional treatment may be needed for the D cell.

Action Date: 06/02/2004

Action: Update or Other Action

DEC Staff: Janes, Bill

Action Description: Final report reviewed and site closure determination completed.

Letter stored at G:\\SPAR\\Spar-Contaminated Sites\\38 Case Files (Contaminated Sites)\\1513 Juneau\\1513.38.052 Former USR Juneau Soil

Treatment Facility\\USR Juneau\\Decision Document.doc.

Action Date: 07/09/2004

Action: Site Closure Approved

DEC Staff: Janes, Bill
Action Description: Not reported

Contaminants:

Staff: Janes, Bill Staff Phone: 9074655208

Staff EMail: Bill.Janes@alaska.gov

Contaminate Name: Not reported ContaminateLevel Description: Not reported

Contaminate Media: This site was closed under previous site closure policy. For more

information contact DEC at (907)46

Contaminate Name2:

ContaminateLevel Description2:

Contaminate Media2:

Contaminate Name3:

Contaminate Name3:

ContaminateLevel Description3:

ContaminateLevel Description3:

Contaminate Media3:

Control Type:

Not reported

Not reported

Not reported

Not reported

Control Details Descriptions: Off-Site Soil & Water Transport Notification

Potential Future Use Of GW For Drinking?: Not reported Current Use Of GW For Drinking?: Not reported Offsite Contam Impacting Soil/Neighboring Properties?: Not reported Contaminated GW Impacting Offsite Properties?: Not reported Documents: Not reported Contaminant CTD: Not reported Contaminant CDD: Not reported Contaminant CDD: Not reported Contaminant CDD: Not reported Contaminant CDR:

MAP FINDINGS Map ID

Direction Distance

Elevation Site **EPA ID Number** Database(s)

7 LEMON CREEK CORRECTIONAL CENTER SHWS S109256727 LUST N/A

2000 LEMON CREEK ROAD; INSIDE FENCED COMPOUND AT LEMON CREEK **East**

1/4-1/2 **JUNEAU, AK 99801**

0.391 mi. 2066 ft.

SHWS: Relative:

Higher File Number: 1513.26.040

Staff: Not Assigned - Contact Evonne Reese at 907-465-5229

Actual: Facility Status: Cleanup Complete 91 ft.

Land Owner: Alaska Department of Corrections - Palmer

Latitude: 58.362666 -134.484050 Longitude:

Contaminated soil (7 cubic yds) excavated and stockpiled on 5/10/93. Problem:

Diesel tank (1000 gal) had results below cleanup values Gasoline tank (670 gal) results of 600 ppm GR0. Maximum security prison. Logistical

problems.Farnell was last staff assigned.

Actions:

Action Date: 05/10/1993

Site Added to Database Action:

DEC Staff: Not Assigned, * Action Description: Not reported

Action Date: 10/11/1999

Action: Leaking Underground Storage Tank Cleanup Initiated - Petroleum

DEC Staff: Not Assigned, Action Description: Not reported

05/08/2001 Action Date:

Action: Site Closure Approved

DEC Staff: Basye, Colin

NFA Letter sent to Dan Breeden, ADOT, Anchorage, following Action Description:

remediation of contamnated soil at USR in Juneau

LUST:

Facility Status: Cleanup Complete Record Key: 1993110013001

Owner: Alaska Department of Corrections - Palmer

Release Date: 05/10/1993 File ID: 1513.26.040

Lat/Lon: 58.36266599999997 -134.48405

Contaminated soil (7 cubic yds) excavated and stockpiled on 5/10/93. Comments:

> Diesel tank (1000 gal) had results below cleanup values Gasoline tank (670 gal) results of 600 ppm GR0. Maximum security prison. Logistical

problems.Farnell was last staff assigned.

C8 **HILDRE PORTA SHOP - JUNEAU** SHWS S109256543 N/A

South **5641 GLACIER HWY** 1/4-1/2 **JUNEAU, AK 99802**

0.410 mi.

Site 1 of 2 in cluster C 2166 ft.

SHWS: Relative:

File Number: 1513.26.059 Lower

Staff: Bruce Wanstall - 9074655210

Actual: Facility Status: Cleanup Complete

33 ft. Land Owner: Harvey Hildre Dba Porta Shop

Latitude: 58.354396 **EDR ID Number**

Direction Distance

Elevation Site Database(s) **EPA ID Number**

HILDRE PORTA SHOP - JUNEAU (Continued)

S109256543

EDR ID Number

Longitude: -134.494680

Trace levels of GRO, DRO, BTEX detected below cleanup levels in lab Problem:

analysis of soil samples. Two 2400-gallon tanks closed-in-place, one gas, one diesel. 3 borings, 5 samples collected at 2-feet bgs, GW at

28-inches.

Actions:

Action Date: 10/24/1998

Action: Leaking Underground Storage Tank Cleanup Initiated - Petroleum

DEC Staff: Wanstall, Bruce

Action Description: Two 2400-gallon tanks closed-in-place, one gas, one diesel. Tanks

covered with concrete.

10/24/1998 Action Date:

Action: Site Added to Database

DEC Staff: Not Assigned, * Not reported Action Description: Action Date: 12/21/1998

Action: Underground Storage Tank Site Characterization or Assessment

DEC Staff: Wanstall, Bruce

Action Description: 3 borings, 5 samples collected at 2-feet bgs, GW at 28-inches.

Action Date: 10/02/2001

Update or Other Action Action: DEC Staff: Pring-Ham, Cynthia

Action Description: Changed Project Manager from Paul Horwath to Bill Janes

Action Date: 03/19/2002

Update or Other Action Action: Wanstall, Bruce DEC Staff:

Action Description: Project manager changed from Janes to Wanstall.

Action Date: 03/21/2002

Site Closure Approved Action: DEC Staff: Wanstall, Bruce Action Description: NFA letter issued to RP.

LUST S105096366

South 5641 GLACIER HWY,

HILDRE PORTA SHOP - JUNEAU

1/4-1/2 JUNEAU, AK

0.410 mi.

C9

2166 ft. Site 2 of 2 in cluster C

LUST: Relative:

Facility Status: Cleanup Complete Lower Record Key: 1998110034501

Actual: Harvey Hildre Dba Porta Shop Owner: 33 ft.

07/06/2001 Release Date: File ID: 1513.26.059

58.354396000000001 -134.49467999999999 Lat/Lon:

Trace levels of GRO, DRO, BTEX detected below cleanup levels in lab Comments:

analysis of soil samples. Two 2400-gallon tanks closed-in-place, one gas, one diesel. 3 borings, 5 samples collected at 2-feet bgs, GW at

28-inches.

N/A

Direction Distance

Elevation Site **EPA ID Number** Database(s)

D10 **PTI - JUNEAU GLACIER HIGHWAY** LUST S106166016 SSE

5505 GLACIER HIGHWAY, N/A

1/4-1/2 JUNEAU, AK

0.448 mi.

Actual:

2368 ft. Site 1 of 2 in cluster D

LUST: Relative:

Facility Status: Cleanup Complete Lower

Record Key: 1997110028002 Owner: PTI Communications

46 ft. Release Date: 07/06/2001 File ID: 1513.26.058

> Lat/Lon: 58.355159 -134.4939

Field screening of excavation soils failed to detect minor DRO Comments:

release to soils in excavation 12feet bgs. No sampling beneath fill

and vent piping. Groundwater not encountered.

D11 **PTI - JUNEAU GLACIER HIGHWAY SHWS** S109256073 **VCP** N/A

SSE 5505 GLACIER HIGHWAY 1/4-1/2 **JUNEAU, AK 99803**

0.448 mi.

2368 ft. Site 2 of 2 in cluster D

SHWS: Relative:

File Number: 1513.26.058 Lower

> Bruce Wanstall - 9074655210 Staff:

Actual: Facility Status: Cleanup Complete 46 ft. Land Owner: PTI Communications

> Latitude: 58.355159 Longitude: -134.493900

Problem: Field screening of excavation soils failed to detect minor DRO

release to soils in excavation 12feet bgs. No sampling beneath fill

and vent piping. Groundwater not encountered.

Actions:

Action Date: 10/07/1997

Site Added to Database Action: DEC Staff: Not Assigned, 3

Action Description: Not reported

Action Date: 10/02/2001

Action: Update or Other Action DEC Staff: Pring-Ham, Cynthia

Action Description: Changed Project Manager from Paul Horwath to Bill Janes

Action Date: 04/22/2002

Action: Update or Other Action

DEC Staff: Janes, Bill

Action Description: Changed project manager from Janes to Wanstall

05/20/2002 Action Date:

Action: Update or Other Action DEC Staff: Wanstall, Bruce

File review and site visit to confirm facility and UST location in Action Description:

Lemon Creek area. Site ranked on the LUST database.

Action Date: 02/18/2004

Action: Update or Other Action DEC Staff: Wanstall, Bruce

Action Description: Streamlined Cleanup Program invitation letter sent to owner/RP **EDR ID Number**

Direction Distance

Elevation Site Database(s) EPA ID Number

PTI - JUNEAU GLACIER HIGHWAY (Continued)

Action Date:

04/30/2004

Action: Cost Recovery Referral

DEC Staff: Foster, Jeff

Action Description: Bill package sent to project manager.

Action Date: 06/14/2004

Action: Cost Recovery Referral DEC Staff: Wanstall, Bruce

Action Description: Cost Recovery notice sent to responsible party and DOL notified.

Action Date: 06/17/2004

Action: Streamlined Cleanup Program

DEC Staff: Wanstall, Bruce

Action Description: Site closure review under Streamlined Cleanup Program; No Further

Action letter prepared to send to RP and landowner concerning the

petroleum release.

Action Date: 06/17/2004

Action: Release Investigation DEC Staff: Wanstall, Bruce

Action Description: RI requirement waived under SCP for low risk site.

Action Date: 06/21/2004

Action: Leaking Underground Storage Tank Cleanup Initiated - Petroleum

DEC Staff: Wanstall, Bruce

Action Description: CAP requirement waived under SCP for low risk site.

Action Date: 06/22/2004

Action: Site Closure Approved DEC Staff: Wanstall, Bruce

Action Description: No Further Action Decision Letter located at

G:\\SPAR\\Spar-Contaminated Sites\\26 Case Files (LUST Sites)\\1513 Juneau\\1513.26.058 PTI - Juneau Glacier Highway\\ NFA PTI Glacier

Action Date: 05/07/2007

Action: Update or Other Action
DEC Staff: Wanstall, Bruce

Action Description: GIS data update using ArcMap & aerial photos and personal knowledge

of the site. Scale is 1:800, accuracy is 25 meters.

VCP:

DEC File Number: 1513.26.058
Facility Status: Cleanup Complete
Staff: Wanstall, Bruce

Hazard Id: 25075

E12 RELIABLE SHEET METAL LUST U003140778
SE 5441 GLACIER HWY UST N/A

1/4-1/2 0.488 mi.

2576 ft. Site 1 of 2 in cluster E

JUNEAU, AK 99801

Relative: LUST:

Lower Facility Status: Cleanup Complete

Record Key: 2001110013101
Owner: Reliable Sheet Metal

Actual: 56 ft.

TC3350501.1s Page 17

EDR ID Number

S109256073

Direction Distance

Elevation Site Database(s) EPA ID Number

RELIABLE SHEET METAL (Continued)

U003140778

EDR ID Number

Release Date: 07/09/2001 File ID: 1513.26.068

Lat/Lon: 58.354809000000003 -134.4930040000001

Comments: Gasoline range hydrocarbons (GRO) were detected at 33 mg/kg, toluene

at 0.570 mg/kg, and ethylbenzene at 1.2 mg/kg in soil collected from

near the water table in one of three soil borings next to the underground storage tank site. An above ground fuel storage tank (AST) and dispenser currenlty occupies the former UST site. The entire area is paved with asphalt except under the AST and dispenser. Groundwater in the area is not used for drinking water purposes.

UST:

Facility ID: 2863
Facility Type: Contractor
Owner ID: 1972

Owner Name: Reliable Sheet Metal
Owner Address: P.O. Box 20222
Owner City,St,Zip: Juneau, AK 99801

Tank ID:

Tank Status: Permanently Out of Use

Tack Capacity: 1100
Tank Product: Gasoline
Installed Date: 06/01/1992
Regulated Tank: Yes

E13 RELIABLE SHEET METAL - JUNEAU SE 5441 GLACIER HWY

SHWS S109255535

N/A

1/4-1/2 JUNEAU, AK 99801 0.488 mi.

2576 ft. Site 2 of 2 in cluster E

Relative:

SHWS:

Lower

File Number: 1513.26.068

Staff: Bruce Wanstall - 9074655210

Actual: 56 ft.

Facility Status: Cleanup Complete
Land Owner: Reliable Sheet Metal

Latitude: 58.354809 Longitude: -134.493004

Problem: Gasoline range hydrocarbons (GRO) were detected at 33 mg/kg, toluene

at 0.570 mg/kg, and ethylbenzene at 1.2 mg/kg in soil collected from

near the water table in one of three soil borings next to the underground storage tank site. An above ground fuel storage tank (AST) and dispenser currenlty occupies the former UST site. The entire area is paved with asphalt except under the AST and dispenser. Groundwater in the area is not used for drinking water purposes.

Actions:

Action Date: 09/21/1992

Action: Update or Other Action
DEC Staff: Wanstall, Bruce

Action Description: Letter from EPA describing Compliance Order #000187 requiring

corrective action following deficiencies cited during site inspection

in September1992.

Action Date: 11/09/1998

Action: Update or Other Action DEC Staff: Wanstall, Bruce

Direction Distance

EDR ID Number Elevation Site **EPA ID Number** Database(s)

RELIABLE SHEET METAL - JUNEAU (Continued)

S109255535

Action Description: Contacted the owner named John, who is located at Jack's

> Plumbing, to obtain the upgraded UST registration form. The Dec was told that the UST was removed in March, April or May of 1998. The tank had been used to hold gasoline for vehicle fueling. DEC was told that the tank had been removed without a certified tank worker with no site assessment at the time of removal. The UST is currenlty sited on the spot where it was formerly buried and is used for the same

purpose as before.

Action Date: 04/11/2001

Action: Leaking Underground Storage Tank Cleanup Initiated - Petroleum

DEC Staff: Basve, Colin

Action Description: Site assessment 4/11/2001

Action Date: 04/11/2001

Action: Site Added to Database

DEC Staff: Not Assigned, * Action Description: Not reported

Action Date: 07/11/2001

Update or Other Action Action:

DEC Staff: Basve, Colin

UST contamination levels below reg limits. No assesssement done on Action Description:

dispenser; deficiency letter sent 7/11/01

10/02/2001 Action Date:

Action: Update or Other Action DEC Staff: Pring-Ham, Cynthia

Action Description: Changed Project Manager from Colin Basye to Bill Janes

Action Date: 06/27/2006

Action: Update or Other Action DEC Staff: Wanstall, Bruce

Action Description: Changed Project Manager from Janes to Wanstall

Action Date: 06/29/2006

Report or Workplan Review - Other Action:

DEC Staff: Wanstall, Bruce

Action Description: Project manager transfer; file review for adequacy of site

assessement.

Action Date: 06/30/2006

Action: Update or Other Action DEC Staff: Wanstall, Bruce

Action Description: Schedule site visit to examine current status.

Action Date: 05/07/2007

Action: **Exposure Tracking Model Ranking**

DEC Staff: Wanstall, Bruce

Baseline ETM ranking and update the GIS data using ArcMap & aerial Action Description:

photograph with personal knowledge of the site. Scale 1:500 accuracy

25 meters.

Action Date: 05/09/2007

Site Closure Approved Action: DEC Staff: Wanstall, Bruce

Action Description: UST Site Assessment detected GRO, toluene and ethylbenzene in soil

Direction Distance

EDR ID Number Elevation **EPA ID Number** Site Database(s)

RELIABLE SHEET METAL - JUNEAU (Continued)

S109255535

N/A

near the water table in one of threel borings at the UST. Due to the apparent release, ADEC requested assessment of the gasoline dispenser. The requirement was later waived and the site closed based on site specific conceptual modeling and pathway evaluation.

02/08/2010 Action Date:

Action: Cost Recovery Referral DEC Staff: Nebeker, Traci

Action Description: LUST Site Time Billing Threshold Report per RFA request.

Action Date: 08/24/2011

Cost Recovery Referral Action: DEC Staff: Wanstall, Bruce

Action Description: DEC evaluated an RP letter in which Schoenamann requested waiver of

> payment for department cleanup oversight. The State has waived previous requests to Schoenamann for financial responsibility and for fuel dispenser assessment that was not completed for the 2001 Smith Bayliss LeResche Report. The waiver of these requests in favor of site closure are not a valid argument for the State to also waive the department expense that resulted from delays by the RP not submitting

the requested information in a timely manner.

14 **CAPITOL DISPOSAL LANDFILL - JUNEAU**

SHWS S107738521 5600 TONSGARD CT **INST CONTROL JUNEAU, AK 99801 AIRS**

0.518 mi. 2734 ft.

South

1/2-1

SHWS: Relative:

File Number: 1513.26.071 Lower

Staff: IC Unit - 9074655229 Actual:

Facility Status: Cleanup Complete - Institutional Controls 29 ft.

Land Owner: Waste Management Inc

Latitude: 58.354079 Longitude: -134.499233

Problem: Surrounding soils contain decaying trash and debris; groundwater was

not encountered in the waste oil UST closure excavation. Chromium was

detected above applicable cleanup level in one of two pit

confirmation samples. In the same samples, petroleum was detected below applicable cleanup levels; chance of contaminant migration is low. Former UST site is given a No Further Remedial Action Planned status with assurance that if the subsurface soils become exposed in the future the Department will be contacted and additional Site

Assessment will be considered.

Actions:

Action Date: 03/17/1999

Action: Leaking Underground Storage Tank Cleanup Initiated - Petroleum

DEC Staff: Wanstall, Bruce

Action Description: Two soil samples collected from the excavation were analyzed for GRO,

BTEX, DRO, PAHs, VOCs, and RCRA metals.

Action Date: 03/17/1999

Site Added to Database Action:

DEC Staff: Not Assigned, ' Action Description: Not reported

Direction Distance

Elevation Site Database(s) EPA ID Number

CAPITOL DISPOSAL LANDFILL - JUNEAU (Continued)

S107738521

EDR ID Number

Action Date: 03/18/1999

Action: Release Investigation
DEC Staff: Wanstall, Bruce

Action Description: Laboratory results for all petroleum analytes fell below applicabe

Method 2 migration to groundwater cleanup levels. Total Chrome concentration of 74ppm was detected in one of two pit closure soil

samples. Source of the release is not determined.

Action Date: 10/02/2001

Action: Update or Other Action DEC Staff: Pring-Ham, Cynthia

Action Description: Changed Project Manager from Colin Basye to Bill Janes

Action Date: 05/01/2002

Action: Update or Other Action DEC Staff: Wanstall, Bruce

Action Description: Changed project manager from Janes to Wanstall. File review of site

status. Site ranked.

Action Date: 04/14/2003

Action: Underground Storage Tank Site Characterization or Assessment

DEC Staff: Wanstall, Bruce

Action Description: File review. Site Assessment approved. Closure request under

consideration.

Action Date: 04/16/2003

Action: Institutional Control Record Established

DEC Staff: Wanstall, Bruce

Action Description: Elevated concentration of chromium was detected in subsurface soil

samples at the site of the former waste oil UST located beneath the unpaved area on the northwest side of the Quonset Hut Shop Building. If these soils become accessible due to construction activities at the site, ADEC will be notified immediately and the contaminated material shall be further assessed and appropriately managed or removed in accordance with ADEC cleanup requirements.

Action Date: 04/17/2003

Action: Conditional Closure Approved

DEC Staff: Wanstall, Bruce

Action Description: Responsible Party representative agrees with Institutional Controls

stating that former UST site is given a No Further Remedial Action Planned status with assurance that if the subsurface soils become exposed in the future the Department will be contacted and additional

Site Assessment will be considered. Letter copied to file

G:\\SPAR\\Spar-Contaminated Sites\\26 Case Files (LUST Sites)\\1513

Juneau\\1513.26.071 Capitol Disposal Landfill - Juneau

Action Date: 05/07/2007

Action: Update or Other Action
DEC Staff: Wanstall. Bruce

Action Description: GIS data update using ArcMap & aerial photographs with personal

knowledge of the site. Scale is 1:800, accuracy is 25 metes.

Inst Control:

File Number: 1513.26.071

Facility Status: Cleanup Complete - Institutional Controls

Direction Distance

EDR ID Number Elevation Site **EPA ID Number** Database(s)

CAPITOL DISPOSAL LANDFILL - JUNEAU (Continued)

S107738521

Land Owner: Waste Management Inc

Action Date: 04/16/2003

Institutional Control Record Established Action:

AIRS:

Facility ID: 304

Region: Northern Alaska Responsible Officials: Not reported Classification: Major [A] Owner Name: Capitol Disposal

Owner Address: 6301 Rosewood Anchorage AK 99518

Operating: Nο

Full PTE: 155.90000000000001

AFS ID: 0211000006 SIC Code: 4953

Willow Weimer Inspector: File Number: 1513.16.002

Sanctioned: No Pending/Active Permit: 0

15 **R&M ENGINEERING - JUNEAU** SHWS S109255540 N/A

SSW **6205 ALAWAY AVENUE JUNEAU, AK 99801** 1/2-1

0.573 mi. 3028 ft.

SHWS: Relative:

1513.26.069 File Number: Lower

Bruce Wanstall - 9074655210 Staff:

Actual: Facility Status: Cleanup Complete

0 ft. Land Owner: M.A. Menzies Dba R&m Engineering Inc

Latitude: 58.359063 -134.507966 Longitude:

Problem: on corner with Glacier Highway Four soil samples taken from 3 borings

at former location of UST (7ft bgs) and dispenser piping run (2ft bgs) had visible sheen. Lab analysis of soils had low levels of GRO and BTEX above cleanup levels. Groundwater 2ft bgs at piping run had

visible sheen.

Actions:

Action Date: 10/24/2000

Action: Underground Storage Tank Site Characterization or Assessment

DEC Staff: Wanstall, Bruce

Three soil borings at former location of UST and dispenser piping. Action Description:

Soil samples from borings in silty gravels below bottom of tank had acrid odor, sheen and high PID screening readings. Piping run sample had sheen. Lab analysis of these soils for GRO/BTEX had low GRO and

BTEX just above cleanup levels.

Action Date: 10/24/2000

Action: Site Added to Database

DEC Staff: Not Assigned, * Action Description: Not reported

Action Date: 12/01/2000

Action: Leaking Underground Storage Tank Cleanup Initiated - Petroleum

DEC Staff: Wanstall, Bruce

Action Description: Site Assessment at removal of the 900gallon gasoline UST in 12/99 was Map ID MAP FINDINGS
Direction

Distance

Elevation Site Database(s) EPA ID Number

R&M ENGINEERING - JUNEAU (Continued)

S109255540

EDR ID Number

not performed by a independent third party. Results of the report not

available to staff.

Action Date: 10/02/2001

Action: Update or Other Action DEC Staff: Pring-Ham, Cynthia

Action Description: Changed Project Manager from Paul Horwath to Bill Janes

Action Date: 03/20/2002

Action: Update or Other Action
DEC Staff: Wanstall, Bruce

Action Description: Project Manager changed from Janes to Wanstall.

Action Date: 04/15/2002

Action: Update or Other Action DEC Staff: Wanstall, Bruce

Action Description: Request sent to RP for additional monitoring of groundwater. Site

ranked.

Action Date: 09/19/2002

Action: Release Investigation DEC Staff: Wanstall, Bruce

Action Description: Lab report with analysis of on-site groundwater sample indicates that

a 3.9ppm hit in the GRO range did not fit the GRO pattern. Plan to resample and analyze for VOCs by 8260B. Approval of plan sent via

email message to consultant.

Action Date: 09/30/2002

Action: Long Term Monitoring Established

DEC Staff: Wanstall, Bruce

Action Description: Groundwater monitoring well sampled for analysis of dissolved VOCs in

water by Method SW8260B. Benzene concentrations in soils detected in

SC soil borings is not migrating to groundwater.

Action Date: 10/25/2002

Action: Site Closure Approved DEC Staff: Wanstall, Bruce

Action Description: Results of method SW8260B lab analysis of 9/30/02 monitoring well

sample show that dissolved petroleum concentrations in groundwater downgradient of former gasoline UST footprint fall below cleanup

levels set forth in 18 AAC 75.345 Table C.

Action Date: 10/25/2002

Action: Long Term Monitoring Complete

DEC Staff: Reese, Evonne

Action Description: Entered by E. Reese 1/24/06

Action Date: 05/07/2007

Action: Update or Other Action
DEC Staff: Wanstall. Bruce

Action Description: GIS data update using ArcMap & aerial photographs with personal

knowledge of the site. Scale 1:800, accuracy 25 meters.

Direction Distance

Elevation Site Database(s) EPA ID Number

16 CONSTRUCTION MACHINERY INC. -JUNEAU SHWS S105755110
SSE 5295 GLACIER HIGHWAY N/A

SSE 5295 GLACIER HIGHWAY 1/2-1 JUNEAU, AK 99801

0.646 mi. 3410 ft.

Relative: SHWS:

Lower File Number: 1513.38.030

Staff: Not Assigned - Contact Evonne Reese at 907-465-5229

Actual: Facility Status: Cleanup Complete
65 ft. Land Owner: Not reported

Latitude: 58.353516 Longitude: -134.492367

Problem: Contaminated soil from drips, spills, and oil changes. Report

summarizes assessment data and proposes corrective action. CAP

approved. Last staff assigned was Schlichting

Actions:

Action Date: 01/13/1995

Action: Update or Other Action

DEC Staff: Rice, Randy

Action Description: (Old R:Base Action Code = RAPR - Remedial Action Plan Review (CS)).

Reviewed combined assessment and cap document. Approved CAP.

Action Date: 06/16/1995

Action: Site Added to Database

DEC Staff: Rice, Randy Action Description: Add site.

Action Date: 12/04/1995

Action: Site Ranked Using the AHRM

DEC Staff: Schlichting, Sally Action Description: Initial ranking.

Action Date: 12/15/1995

Action: Site Closure Approved DEC Staff: Schlichting, Sally

Action Description: Site Closure Approved this date.

Action Date: 05/07/2007

Action: GIS Position Updated DEC Staff: Wanstall, Bruce

Action Description: GIS update using ArcMap & aerial photo with personal knowledge of the

site. Scale 1:500 X 25 meter. Delete the following comment due to inaccruacy: Corrected Long/Lat, structure in approixmate location based on Maporama, Alltopo, & local city map, Updated by Shannon and

Wilson

Contaminants:

Staff: Not Assigned - Contact Evonne Reese

Staff Phone: 907-465-5229

Staff EMail: evonne.reese@alaska.gov

Contaminate Name: Not reported ContaminateLevel Description: Not reported

Contaminate Media: This site was closed under previous site closure policy. For more

information contact DEC at (907)46

Contaminate Name2: Not reported ContaminateLevel Description2: Not reported Contaminate Media2: Not reported

EDR ID Number

Direction Distance

EDR ID Number Elevation Site **EPA ID Number** Database(s)

CONSTRUCTION MACHINERY INC. -JUNEAU (Continued)

S105755110

S109256481

N/A

SHWS

Contaminate Name3: Not reported Not reported ContaminateLevel Description3: Not reported Contaminate Media3: No ICs Required Control Type:

Control Details Descriptions: Off-Site Soil & Water Transport Notification

Potential Future Use Of GW For Drinking?: Not reported Current Use Of GW For Drinking?: Not reported Offsite Contam Impacting Soil/Neighboring Properties?: Not reported Contaminated GW Impacting Offsite Properties?: Not reported Documents: Not reported Contaminant CTD: Not reported Contaminant CDD: Not reported Contaminant CDR: Not reported

LEWIS MOTORS, INCORPORATED 17

SSE 5245 GLACIER HWY; 1/2-1 **JUNEAU, AK 99801**

0.707 mi. 3731 ft.

SHWS: Relative:

1513.26.024 File Number: Lower

> No Longer Assigned - 9074655390 Staff:

Facility Status: Actual: Cleanup Complete 65 ft. Land Owner: Harley Lewis

58.352789 Latitude: Longitude: -134.492392

Problem: Farnell was last staff assigned.

09/09/1996

Actions:

Action Date:

Action Date: 09/08/1996

Action: Site Added to Database

DEC Staff: Not Assigned, * Action Description: Not reported

Action: Leaking Underground Storage Tank Cleanup Initiated - Petroleum

DEC Staff: Not Assigned,

Action Description: LCAU; 30-50 cyds diesel contaminated soil excavated in conjunction

with tank closure. Tank removed. Release investigation underway as of

9-9-96. : LCAU date changed DB conversion

Action Date: 10/25/1996

Action: Underground Storage Tank Site Characterization or Assessment

DEC Staff: Not Assigned, *

Action Description: SA1A; Contamination from diesel LUST spread subsurface in northerly

direction in small interface zone between 2.6 ft. of overburden and

bottom clay layer (many feet thick). 65 cyds of affected soil.

Action Date: 10/25/1996

Action: Release Investigation DEC Staff: Not Assigned, '

Action Description: SA2A; Report contains corrective action plan. Plan approved with a

11-20-96 letter to consultant (Easton).

Action Date: 11/20/1997

Update or Other Action Action:

Direction Distance

EDR ID Number Elevation Site **EPA ID Number** Database(s)

LEWIS MOTORS, INCORPORATED (Continued)

S109256481

S109255610

N/A

SHWS

VCP

DEC Staff: Not Assigned, *

ADEC sends Notification of Intent to Cost Recover Letter to Current Action Description:

Owner: HARLEY LEWIS

Action Date: 11/24/1997

Site Closure Approved Action: DEC Staff: Not Assigned, ' Action Description: Not reported

05/07/2007 Action Date:

Action: Update or Other Action Wanstall, Bruce DEC Staff:

Action Description: GIS data update/correction using ArcMap with aerial photos and

personal knowledge of the site. Scale 1:500; 25 meter accuracy.

18 **WILLIAMS EXPRESS STORE #5034 - JUNEAU** wsw

6585 GLACIER HIGHWAY

JUNEAU, AK 1/2-1

0.756 mi. 3993 ft.

SHWS: Relative:

File Number: 1513.26.074 Lower

Staff: Keather Mcloone - 9072697526

Actual: Facility Status: Cleanup Complete 40 ft. Land Owner: Holiday Alaska, Inc.

Latitude: 58.358533 Longitude: -134.520662

Problem: Stockpiled soil tested for contamination levels; 50 cubic yards

> transported off-site for incorporation into asphalt aggregate; boring advanced in location of highest known point of benzene contamination and finished as a monitoring well; no groundwater contamination found; no soil contamination identified. Original entry: Residual benzene in soil exceeds most stringent cleanup levels. 50 cubic yards

of soil stockpiled on-site; corrective action plan pending.

Actions:

Action Date: 12/21/2003

Site Added to Database Action:

DEC Staff: Not Assigned, * Action Description: Not reported

Action Date: 04/05/2004

Action: Underground Storage Tank Site Characterization or Assessment

DEC Staff: Wanstall, Bruce

Action Description: Site Assessment Form signed 3/31/04 and submitted to DEC 4/5/04.

Petroleum soil contamination observed and confirmed by analysis.

Groundwater contamination not observed or identified.

Action Date: 05/03/2004

Update or Other Action Action: DEC Staff: Wanstall, Bruce

Action Description: File review for Site Characterization and cleanup level approval.

> Ground water monitoring well proposed for residual soil impacts: discussion with local asphalt plant operator for contaminated soil

treatment.

Map ID MAP FINDINGS

Direction Distance

Elevation Site Database(s) EPA ID Number

WILLIAMS EXPRESS STORE #5034 - JUNEAU (Continued)

S109255610

EDR ID Number

Action Date: 05/04/2004
Action: Site Visit
DEC Staff: Wanstall, Bruce

Action Description: Site inspection for available surface water ponds to monitor for

off-site migration of residual benzene soil contamination. A stream

located adjacent to property line to the east.

Action Date: 05/26/2004

Action: Streamlined Cleanup Program

DEC Staff: Wanstall, Bruce

Action Description: Site reviewed and accepted into Program as a low risk site.

Action Date: 06/02/2004

Action: Leaking Underground Storage Tank Corrective Action Underway

DEC Staff: Wanstall, Bruce

Action Description: Approval for soil remediation plan faxed to S&W; Site Assessment and

Release Investigation approval letter completed and sent.

Action Date: 06/02/2004

Action: Leaking Underground Storage Tank Cleanup Initiated - Petroleum

DEC Staff: Pring-Ham, Cynthia
Action Description: Added the Administrator.

Action Date: 10/04/2004

Action: Update or Other Action DEC Staff: Wanstall, Bruce

Action Description: Site inspected by staff. Consultant confirmed that soil was

transported off-site for remedial treatment and will forward confirmation. RP has left the state; contact info will be forwarded and decision on groundwater assessment to obtain site closure.

Action Date: 11/17/2004

Action: Long Term Monitoring Established

DEC Staff: Wanstall, Bruce

Action Description: Groundwater monitoring workplan reviewed and approval mailed to RP

consultant and copied to RP.

Action Date: 09/09/2005

Action: Update or Other Action

DEC Staff: Bush, Lynne

Action Description: File transferred from Wanstall to Bush

Action Date: 10/20/2005

Action: Report or Workplan Review - Other

DEC Staff: Bush, Lynne

Action Description: Review of file contents to determine current site status and if site

closure is possible.

Action Date: 11/10/2005

Action: Update or Other Action

DEC Staff: Bush, Lynne

Action Description: Decision Document approving No Further Action prepared and mailed to

Rebecca Brown, The Williams Companies.

Action Date: 11/10/2005

Action: Cleanup Complete Determination Issued

DEC Staff: Bush, Lynne

Map ID MAP FINDINGS
Direction

Distance

Elevation Site Database(s) EPA ID Number

WILLIAMS EXPRESS STORE #5034 - JUNEAU (Continued)

S109255610

EDR ID Number

Action Description: Based upon the information provided to date, ADEC has determined that

the cleanup actions employed at this site were effective in removing the major sources of the contamination above the cleanup levels and the site does not pose a risk to human health or the environment. As a result of this determination, the site requires no further cleanup action and is considered closed in regards to its environmental

status.

Action Date: 11/10/2005

Action: Update or Other Action

DEC Staff: Bush, Lynne

Action Description: Monitoring well B1MW must still be decommissioned.

Action Date: 11/10/2005

Action: Long Term Monitoring Complete

DEC Staff: Reese, Evonne

Action Description: Entered by E. Reese 1/24/06

Action Date: 11/15/2005

Action: Report or Workplan Review - Other

DEC Staff: Mcloone, Keather

Action Description: Well decommissioning report for B1MW received.

Action Date: 05/07/2007

Action: Update or Other Action
DEC Staff: Wanstall, Bruce

Action Description: GIS data correction using ArcMap with aerial photograph and personal

knowledge of the site. Scale 1:000; accuracy is 25 meters.

Action Date: 02/05/2010

Action: Cost Recovery Referral

DEC Staff: Nebeker, Traci

Action Description: LUST Site Time Billing Threshold Report per RFA request.

VCP:

DEC File Number: 1513.26.074
Facility Status: Cleanup Complete
Staff: Mcloone, Keather

Hazard Id: 23124

ORPHAN SUMMARY

City	EDR ID	Site Name	Site Address	Zip	Database(s)
JUNEAU	S111750278	RESIDENCE - 9209 & 9211 SHARON STR	9209TH & 9211 SHARON ST	99801	SHWS
JUNEAU	S109256729	CBJ - FLEET MAINTENANCE	1300 W 9TH HARBOR WAY	99801	SHWS
JUNEAU	S105246771	CBJ - LEMON CREEK LIFT STATION	ADJ TO FRED MEYER OLD GLACIER	99801	LUST
JUNEAU	S109255309	CBJ - LEMON CREEK LIFT STATION	ADJ TO FRED MEYER OLD GLACIER	99801	SHWS
JUNEAU	S107029230	AT&T ALASCOM WHEELER CREEK REPEATE	E ADMIRALTY IS	99801	SHWS
JUNEAU	S104893264	LEMON CREEK POLICE STATION	ALAWAY AVE		SHWS, VCP
JUNEAU	2008435578	1899 ALEX HOLDEN WAY	1899 ALEX HOLDEN WAY		HMIRS
JUNEAU	1014915264	USDA FS TONGASS NF: DUCK CREEK ADM	9050 ATLIN RD NW CORNER OF ALL	99801	CERCLIS
JUNEAU	2011967349	AURORA HARBOR 1600 HARBOR WAY F FL	AURORA HARBOR 1600 HARBOR WAY		ERNS
JUNEAU	S109256480	CBJ - WELL FIELD IN LAST CHANCE BA	BASIN RD	99801	SHWS
JUNEAU	S109256703	CAPITAL SCHOOL UST GENERAL TANK #2	CAPTIAL SCH	99801	SHWS
JUNEAU	S110118784	JUNEAU, CITY & BOROUGH OF - THANE	CITY & BOROUGH OF JUNEAU		SWF/LF
JUNEAU	S108540253	USFS DUCK CREEK ADMINISTRATION	NW CORNER OF ATLIN DR & TESLI	99801	SHWS
JUNEAU	S106079053	NETS BUILDING	CORNER HOSPITAL DR	99801	SHWS, INST CONTROL
JUNEAU	U003140269	LAWSON CREEK LIFT STATION	DOUGLAS HWY	99801	UST
JUNEAU	U003140256	WEST JUNEAU LIFT STATION	DOUGLAS HWY AT JUNEAU BRG	99801	LUST, UST
JUNEAU	S109255377	CBJ - WEST JUNEAU LIFT STATION	DOUGLAS HWY AT JUNEAU BRG	99801	SHWS
JUNEAU	S107028887	EAGLECREST MAINTENANCE SHOP	S END FISH CREEK RD	99801	SHWS
JUNEAU	S105961707	HOBART BAY LOGGING CAMP	S END OF STEVENS PSGE	99801	SHWS
JUNEAU	1004670374	AEL&P SNETTISHAM POWER PLANT	NORTH END, SPEEL ARM	99801	RCRA-NonGen
JUNEAU	S104893255	ENGINEERS CUTOFF RV PARK	ENGINEERS CUTOFF RD	99801	SHWS
JUNEAU	S109256436	AERO SERVICES INCORPORATED	FGATE 9203	99801	SHWS
JUNEAU	S109255274	CBJ - EAGLECREST SKI AREA	1 FISH CREEK RD	99801	SHWS
JUNEAU	S109254676	CBJ - SOUTH FRANKLIN ST LIFT STATI	S FRANKLIN LIFT STA	99801	SHWS, INST CONTROL
JUNEAU	1003880109	JUNEAU LDFL	GLACIER HWY, MI 5.5	99801	CERC-NFRAP
JUNEAU	S105246716	11 MILE COMMUNICATIONS SITE	11 GLACIER HWY	99801	LUST
JUNEAU	U003140913	JUNEAU READY MIX INCORPORATED	5717 GLACIER HWY	99801	LUST, UST
JUNEAU	U003140260	TWIN LAKES LIFT STATION	35 GLACIER HWY	99801	UST
JUNEAU	U003951928	AUKE BAY HARBOR WASTE OIL	118 GLACIER HWY	99801	UST
JUNEAU	S105755109	ADOT&PF JUNEAU EQUIPMENT YARD	GLACIER HWY	99801	SHWS
JUNEAU	S105096373	CBJ TWIN LAKES UTILITY STATION	35 GLACIER HWY	99801	LUST
JUNEAU	U003140266	AUKE BAY HARBOR - JUNEAU	118 GLACIER HWY	99801	LUST
JUNEAU	S109254531	CBJ VALLEY COURT LIFT STATION	GLACIER HWY	99801	SHWS, INST CONTROL
JUNEAU	S109256438	11 MILE COMMUNICATIONS SITE	11 GLACIER HWY	99801	SHWS
JUNEAU	S109256694	ALASKA LAUNDRY AND CLEANERS - JUNE	1114 GLACIER HIGHWAY AT 12TH S	99801	SHWS
JUNEAU	S109256864	CBJ TWIN LAKES UTILITY STATION	35 GLACIER HWY	99801	SHWS
JUNEAU	S109256866	AUKE BAY HARBOR - JUNEAU	118 GLACIER HWY	99801	SHWS
JUNEAU	S109255279	GAS N GO - JUNEAU	5165 GRANTS PLZ	99801	SHWS
JUNEAU	2006806641	HARBOR WAY	HARBOR WAY		ERNS
JUNEAU	2011969605	HARRIS HARBOR FINGER 4 SLIP 40 160	HARRIS HBR		ERNS
JUNEAU	92265558	HARRIS HARBOR ON HARBOR WAY	HARRIS HARBOR ON HARBOR WAY		ERNS
JUNEAU	S109568028	THANE BUNKER FUEL TANKS	HEAD OF THANE RD	99801	SHWS
JUNEAU	S106474650	GREENS CREEK, HECLA, ADMIRALTY ISL	HECLA GREENS CRK		SWF/LF

Count: 65 records. ORPHAN SUMMARY

City	EDR ID	Site Name	Site Address	Zip	Database(s)
JUNEAU	S109256716	HOLLAND AMERICA WESTOURS	3421 HOSPITAL DR	99801	SHWS
JUNEAU	S107504829	WINGS AIRCARGO BUILDING	JUNEAU AIRPORT	99801	SHWS
JUNEAU	S109256693	DELTA AIR CARGO	JUNEAU INTERNATIONAL AIRPORT	99801	SHWS
JUNEAU	S104893259	LEMON CREEK STOCKPILE	LEMON CRK	99801	SHWS
JUNEAU	S109256731	FAA - LENA POINT RCAG FACILITY	LENA PT	99801	SHWS
JUNEAU	S109256823	AEL&P - SNETTISHAM POWERHOUSE	LOCATION SNETTISHAM INLT	99801	SHWS
JUNEAU	S111331851	SOA LEGISLATIVE FINANCE BUILDING	430 MAIN STREET SW CORNER OF 5	99801	SHWS
JUNEAU	S105464279	SKATEBOARD PARK	MENDENHALL LOOP RD		SHWS, INST CONTROL, VCP
JUNEAU	U003140268	LEMON CREEK A LIFT STATION	MILE 77 OLD GLACIER HWY END OF	99801	UST
JUNEAU	1014386112	COEUR ALASKA INC KENSINGTON GOLD M	45 MILES NORTH OF JUNEAU	99801	RCRA-LQG
JUNEAU	S109256863	CBJ OUTER DRIVE UTILITY STATION	OUTER DR	99801	SHWS
JUNEAU	S105555680	PERSEVERANCE MILL	PERSEVERANCE MINE TRL	99801	SHWS
JUNEAU	S109256439	JUNEAU DAIRIES DISTRICT, INCORPORA	8403 PORTAGE BLVD	99801	SHWS
JUNEAU	S106079054	MENDENHALL WW TREATMENT PLANT	100 RADCLIFFE RD	99801	SHWS
JUNEAU	S105246731	CBJ - PUBLIC WORKS UTILITIES DIVIS	5433 SHAUNE DR	99801	LUST
JUNEAU	S109254666	CBJ - PUBLIC WORKS UTILITIES DIVIS	5433 SHAUNE DR	99801	SHWS, INST CONTROL
JUNEAU	S109254538	CBJ JUNEAU AIRPORT MAINTENANCE FAC	SHELL SIMMONS DR	99801	SHWS, INST CONTROL
JUNEAU	S109256606	AEL& P TAKU INLET EAST TERMINAL SN	E TAKU INLT	99801	SHWS
JUNEAU	1000311676	THANE MINE DUMP	THANE ROAD	99801	CERCLIS, FINDS
JUNEAU	S109256577	WARD AIR	WARD AIR	99801	SHWS
JUNEAU COUNTY	M300003359	JUNEAU READY MIX, INC.	LEMON CREEK PIT		MINES
JUNEAU COUNTY	2011975007	UNKNOWN SHEEN 1400 HARBOR WAY	UNKNOWN SHEEN 1400 HARBOR WAY		ERNS

To maintain currency of the following federal and state databases, EDR contacts the appropriate governmental agency on a monthly or quarterly basis, as required.

Number of Days to Update: Provides confirmation that EDR is reporting records that have been updated within 90 days from the date the government agency made the information available to the public.

STANDARD ENVIRONMENTAL RECORDS

Federal NPL site list

NPL: National Priority List

National Priorities List (Superfund). The NPL is a subset of CERCLIS and identifies over 1,200 sites for priority cleanup under the Superfund Program. NPL sites may encompass relatively large areas. As such, EDR provides polygon coverage for over 1,000 NPL site boundaries produced by EPA's Environmental Photographic Interpretation Center (EPIC) and regional EPA offices.

Date of Government Version: 05/08/2012 Source: EPA
Date Data Arrived at EDR: 05/10/2012 Telephone: N/A

Number of Days to Update: 5 Next Scheduled EDR Contact: 07/23/2012
Data Release Frequency: Quarterly

NPL Site Boundaries

Sources

EPA's Environmental Photographic Interpretation Center (EPIC)

Telephone: 202-564-7333

EPA Region 1 EPA Region 6

Telephone 617-918-1143 Telephone: 214-655-6659

EPA Region 3 EPA Region 7

Telephone 215-814-5418 Telephone: 913-551-7247

EPA Region 4 EPA Region 8

Telephone 404-562-8033 Telephone: 303-312-6774

EPA Region 5 EPA Region 9

Telephone 312-886-6686 Telephone: 415-947-4246

EPA Region 10

Telephone 206-553-8665

Proposed NPL: Proposed National Priority List Sites

A site that has been proposed for listing on the National Priorities List through the issuance of a proposed rule in the Federal Register. EPA then accepts public comments on the site, responds to the comments, and places on the NPL those sites that continue to meet the requirements for listing.

Date of Government Version: 03/30/2012 Source: EPA
Date Data Arrived at EDR: 04/05/2012 Telephone: N/A

Number of Days to Update: 40 Next Scheduled EDR Contact: 07/23/2012
Data Release Frequency: Quarterly

NPL LIENS: Federal Superfund Liens

Federal Superfund Liens. Under the authority granted the USEPA by CERCLA of 1980, the USEPA has the authority to file liens against real property in order to recover remedial action expenditures or when the property owner received notification of potential liability. USEPA compiles a listing of filed notices of Superfund Liens.

Date of Government Version: 10/15/1991 Date Data Arrived at EDR: 02/02/1994 Date Made Active in Reports: 03/30/1994

Number of Days to Update: 56

Source: EPA Telephone: 202-564-4267 Last EDR Contact: 08/15/2011

Next Scheduled EDR Contact: 11/28/2011 Data Release Frequency: No Update Planned

Federal Delisted NPL site list

DELISTED NPL: National Priority List Deletions

The National Oil and Hazardous Substances Pollution Contingency Plan (NCP) establishes the criteria that the EPA uses to delete sites from the NPL. In accordance with 40 CFR 300.425.(e), sites may be deleted from the NPL where no further response is appropriate.

Date of Government Version: 03/30/2012 Date Data Arrived at EDR: 04/05/2012 Date Made Active in Reports: 05/15/2012

Number of Days to Update: 40

Source: EPA Telephone: N/A

Last EDR Contact: 04/05/2012

Next Scheduled EDR Contact: 07/23/2012 Data Release Frequency: Quarterly

Federal CERCLIS list

CERCLIS: Comprehensive Environmental Response, Compensation, and Liability Information System

CERCLIS contains data on potentially hazardous waste sites that have been reported to the USEPA by states, municipalities, private companies and private persons, pursuant to Section 103 of the Comprehensive Environmental Response, Compensation, and Liability Act (CERCLA). CERCLIS contains sites which are either proposed to or on the National Priorities List (NPL) and sites which are in the screening and assessment phase for possible inclusion on the NPL.

Date of Government Version: 12/27/2011 Date Data Arrived at EDR: 02/27/2012 Date Made Active in Reports: 03/12/2012

Number of Days to Update: 14

Source: EPA

Telephone: 703-412-9810 Last EDR Contact: 05/29/2012

Next Scheduled EDR Contact: 09/10/2012 Data Release Frequency: Quarterly

FEDERAL FACILITY: Federal Facility Site Information listing

A listing of National Priority List (NPL) and Base Realignment and Closure (BRAC) sites found in the Comprehensive Environmental Response, Compensation and Liability Information System (CERCLIS) Database where EPA Federal Facilities Restoration and Reuse Office is involved in cleanup activities.

Date of Government Version: 12/10/2010 Date Data Arrived at EDR: 01/11/2011 Date Made Active in Reports: 02/16/2011

Number of Days to Update: 36

Source: Environmental Protection Agency

Telephone: 703-603-8704 Last EDR Contact: 04/12/2012

Next Scheduled EDR Contact: 07/23/2012 Data Release Frequency: Varies

Federal CERCLIS NFRAP site List

CERCLIS-NFRAP: CERCLIS No Further Remedial Action Planned

Archived sites are sites that have been removed and archived from the inventory of CERCLIS sites. Archived status indicates that, to the best of EPA's knowledge, assessment at a site has been completed and that EPA has determined no further steps will be taken to list this site on the National Priorities List (NPL), unless information indicates this decision was not appropriate or other considerations require a recommendation for listing at a later time. This decision does not necessarily mean that there is no hazard associated with a given site; it only means that, based upon available information, the location is not judged to be a potential NPL site.

Date of Government Version: 12/28/2011 Date Data Arrived at EDR: 02/27/2012 Date Made Active in Reports: 03/12/2012

Number of Days to Update: 14

Source: EPA

Telephone: 703-412-9810 Last EDR Contact: 05/29/2012

Next Scheduled EDR Contact: 09/10/2012 Data Release Frequency: Quarterly

Federal RCRA CORRACTS facilities list

CORRACTS: Corrective Action Report

CORRACTS identifies hazardous waste handlers with RCRA corrective action activity.

Date of Government Version: 08/19/2011 Date Data Arrived at EDR: 08/31/2011 Date Made Active in Reports: 01/10/2012

Number of Days to Update: 132

Source: EPA

Telephone: 800-424-9346 Last EDR Contact: 05/15/2012

Next Scheduled EDR Contact: 08/27/2012 Data Release Frequency: Quarterly

Federal RCRA non-CORRACTS TSD facilities list

RCRA-TSDF: RCRA - Treatment, Storage and Disposal

RCRAInfo is EPA's comprehensive information system, providing access to data supporting the Resource Conservation and Recovery Act (RCRA) of 1976 and the Hazardous and Solid Waste Amendments (HSWA) of 1984. The database includes selective information on sites which generate, transport, store, treat and/or dispose of hazardous waste as defined by the Resource Conservation and Recovery Act (RCRA). Transporters are individuals or entities that move hazardous waste from the generator offsite to a facility that can recycle, treat, store, or dispose of the waste. TSDFs treat, store, or dispose of the waste.

Date of Government Version: 03/15/2012 Date Data Arrived at EDR: 04/04/2012 Date Made Active in Reports: 05/15/2012 Number of Days to Update: 41 Source: Environmental Protection Agency Telephone: (206) 553-1200 Last EDR Contact: 04/04/2012

Next Scheduled EDR Contact: 07/16/2012 Data Release Frequency: Quarterly

Federal RCRA generators list

RCRA-LQG: RCRA - Large Quantity Generators

RCRAInfo is EPA's comprehensive information system, providing access to data supporting the Resource Conservation and Recovery Act (RCRA) of 1976 and the Hazardous and Solid Waste Amendments (HSWA) of 1984. The database includes selective information on sites which generate, transport, store, treat and/or dispose of hazardous waste as defined by the Resource Conservation and Recovery Act (RCRA). Large quantity generators (LQGs) generate over 1,000 kilograms (kg) of hazardous waste, or over 1 kg of acutely hazardous waste per month.

Date of Government Version: 03/15/2012
Date Data Arrived at EDR: 04/04/2012
Date Made Active in Reports: 05/15/2012

Number of Days to Update: 41

Source: Environmental Protection Agency

Telephone: (206) 553-1200 Last EDR Contact: 04/04/2012

Next Scheduled EDR Contact: 07/16/2012 Data Release Frequency: Quarterly

RCRA-SQG: RCRA - Small Quantity Generators

RCRAInfo is EPA's comprehensive information system, providing access to data supporting the Resource Conservation and Recovery Act (RCRA) of 1976 and the Hazardous and Solid Waste Amendments (HSWA) of 1984. The database includes selective information on sites which generate, transport, store, treat and/or dispose of hazardous waste as defined by the Resource Conservation and Recovery Act (RCRA). Small quantity generators (SQGs) generate between 100 kg and 1,000 kg of hazardous waste per month.

Date of Government Version: 03/15/2012 Date Data Arrived at EDR: 04/04/2012 Date Made Active in Reports: 05/15/2012 Number of Days to Update: 41 Source: Environmental Protection Agency Telephone: (206) 553-1200

Last EDR Contact: 04/04/2012

Next Scheduled EDR Contact: 07/16/2012 Data Release Frequency: Quarterly

RCRA-CESQG: RCRA - Conditionally Exempt Small Quantity Generators

RCRAInfo is EPA's comprehensive information system, providing access to data supporting the Resource Conservation and Recovery Act (RCRA) of 1976 and the Hazardous and Solid Waste Amendments (HSWA) of 1984. The database includes selective information on sites which generate, transport, store, treat and/or dispose of hazardous waste as defined by the Resource Conservation and Recovery Act (RCRA). Conditionally exempt small quantity generators (CESQGs) generate less than 100 kg of hazardous waste, or less than 1 kg of acutely hazardous waste per month.

Date of Government Version: 03/15/2012 Date Data Arrived at EDR: 04/04/2012 Date Made Active in Reports: 05/15/2012 Number of Days to Update: 41 Source: Environmental Protection Agency Telephone: (206) 553-1200 Last EDR Contact: 04/04/2012

Next Scheduled EDR Contact: 07/16/2012 Data Release Frequency: Varies

Federal institutional controls / engineering controls registries

US ENG CONTROLS: Engineering Controls Sites List

A listing of sites with engineering controls in place. Engineering controls include various forms of caps, building foundations, liners, and treatment methods to create pathway elimination for regulated substances to enter environmental media or effect human health.

Date of Government Version: 12/30/2011 Date Data Arrived at EDR: 12/30/2011 Date Made Active in Reports: 01/10/2012

Number of Days to Update: 11

Source: Environmental Protection Agency

Telephone: 703-603-0695 Last EDR Contact: 06/11/2012

Next Scheduled EDR Contact: 09/24/2012 Data Release Frequency: Varies

US INST CONTROL: Sites with Institutional Controls

A listing of sites with institutional controls in place. Institutional controls include administrative measures, such as groundwater use restrictions, construction restrictions, property use restrictions, and post remediation care requirements intended to prevent exposure to contaminants remaining on site. Deed restrictions are generally required as part of the institutional controls.

Date of Government Version: 12/30/2011 Date Data Arrived at EDR: 12/30/2011 Date Made Active in Reports: 01/10/2012

Number of Days to Update: 11

Source: Environmental Protection Agency

Telephone: 703-603-0695 Last EDR Contact: 06/11/2012

Next Scheduled EDR Contact: 09/24/2012 Data Release Frequency: Varies

Federal ERNS list

ERNS: Emergency Response Notification System

Emergency Response Notification System. ERNS records and stores information on reported releases of oil and hazardous substances.

Date of Government Version: 04/02/2012 Date Data Arrived at EDR: 04/03/2012 Date Made Active in Reports: 06/14/2012

Number of Days to Update: 72

Source: National Response Center, United States Coast Guard

Telephone: 202-267-2180 Last EDR Contact: 04/03/2012

Next Scheduled EDR Contact: 07/16/2012 Data Release Frequency: Annually

State- and tribal - equivalent CERCLIS

SHWS: Contaminated Sites Database

State Hazardous Waste Sites. State hazardous waste site records are the states' equivalent to CERCLIS. These sites may or may not already be listed on the federal CERCLIS list. Priority sites planned for cleanup using state funds (state equivalent of Superfund) are identified along with sites where cleanup will be paid for by potentially responsible parties. Available information varies by state.

Date of Government Version: 05/11/2012 Date Data Arrived at EDR: 05/11/2012 Date Made Active in Reports: 05/21/2012

Number of Days to Update: 10

Source: Department of Environmental Conservation

Telephone: 907-451-2143 Last EDR Contact: 06/14/2012

Next Scheduled EDR Contact: 09/03/2012 Data Release Frequency: Semi-Annually

State and tribal landfill and/or solid waste disposal site lists

SWF/LF: Solid Waste Facilities

Solid Waste Facilities/Landfill Sites. SWF/LF type records typically contain an inventory of solid waste disposal facilities or landfills in a particular state. Depending on the state, these may be active or inactive facilities or open dumps that failed to meet RCRA Subtitle D Section 4004 criteria for solid waste landfills or disposal sites.

Date of Government Version: 04/02/2012 Date Data Arrived at EDR: 04/10/2012 Date Made Active in Reports: 04/26/2012

Number of Days to Update: 16

Source: Department of Environmental Conservation

Telephone: 907-269-7632 Last EDR Contact: 04/02/2012

Next Scheduled EDR Contact: 07/16/2012 Data Release Frequency: Semi-Annually

State and tribal leaking storage tank lists

LUST: Leaking Underground Storage Tank Database

Leaking Underground Storage Tank Incident Reports. LUST records contain an inventory of reported leaking underground storage tank incidents. Not all states maintain these records, and the information stored varies by state.

Date of Government Version: 05/21/2012 Date Data Arrived at EDR: 05/22/2012 Date Made Active in Reports: 06/21/2012

Number of Days to Update: 30

Source: Department of Environmental Conservation

Telephone: 907-465-5301 Last EDR Contact: 05/22/2012

Next Scheduled EDR Contact: 09/03/2012 Data Release Frequency: Semi-Annually

INDIAN LUST R9: Leaking Underground Storage Tanks on Indian Land LUSTs on Indian land in Arizona, California, New Mexico and Nevada

Date of Government Version: 02/14/2012 Date Data Arrived at EDR: 02/17/2012 Date Made Active in Reports: 05/15/2012

Number of Days to Update: 88

Source: Environmental Protection Agency

Telephone: 415-972-3372 Last EDR Contact: 04/30/2012

Next Scheduled EDR Contact: 08/13/2012 Data Release Frequency: Quarterly

INDIAN LUST R4: Leaking Underground Storage Tanks on Indian Land LUSTs on Indian land in Florida, Mississippi and North Carolina.

Date of Government Version: 12/14/2011 Date Data Arrived at EDR: 12/15/2011 Date Made Active in Reports: 01/10/2012

Number of Days to Update: 26

Source: EPA Region 4 Telephone: 404-562-8677 Last EDR Contact: 04/30/2012

Next Scheduled EDR Contact: 08/13/2012 Data Release Frequency: Semi-Annually

INDIAN LUST R10: Leaking Underground Storage Tanks on Indian Land LUSTs on Indian land in Alaska, Idaho, Oregon and Washington.

Date of Government Version: 02/01/2012 Date Data Arrived at EDR: 02/02/2012 Date Made Active in Reports: 05/15/2012

Number of Days to Update: 103

Source: EPA Region 10 Telephone: 206-553-2857 Last EDR Contact: 04/30/2012

Next Scheduled EDR Contact: 08/13/2012 Data Release Frequency: Quarterly

INDIAN LUST R1: Leaking Underground Storage Tanks on Indian Land
A listing of leaking underground storage tank locations on Indian Land.

Date of Government Version: 10/01/2011 Date Data Arrived at EDR: 11/01/2011 Date Made Active in Reports: 11/11/2011

Number of Days to Update: 10

Source: EPA Region 1 Telephone: 617-918-1313 Last EDR Contact: 05/01/2012

Next Scheduled EDR Contact: 08/13/2012 Data Release Frequency: Varies

INDIAN LUST R6: Leaking Underground Storage Tanks on Indian Land LUSTs on Indian land in New Mexico and Oklahoma.

Date of Government Version: 09/12/2011 Date Data Arrived at EDR: 09/13/2011 Date Made Active in Reports: 11/11/2011

Number of Days to Update: 59

Source: EPA Region 6 Telephone: 214-665-6597 Last EDR Contact: 04/23/2012

Next Scheduled EDR Contact: 08/13/2012 Data Release Frequency: Varies

INDIAN LUST R7: Leaking Underground Storage Tanks on Indian Land LUSTs on Indian land in Iowa, Kansas, and Nebraska

Date of Government Version: 02/07/2012 Date Data Arrived at EDR: 02/17/2012 Date Made Active in Reports: 05/15/2012

Number of Days to Update: 88

Source: EPA Region 7 Telephone: 913-551-7003 Last EDR Contact: 04/30/2012

Next Scheduled EDR Contact: 08/13/2012 Data Release Frequency: Varies

INDIAN LUST R8: Leaking Underground Storage Tanks on Indian Land

LUSTs on Indian land in Colorado, Montana, North Dakota, South Dakota, Utah and Wyoming.

Date of Government Version: 08/18/2011 Date Data Arrived at EDR: 08/19/2011 Date Made Active in Reports: 09/13/2011

Number of Days to Update: 25

Source: EPA Region 8 Telephone: 303-312-6271 Last EDR Contact: 04/30/2012

Next Scheduled EDR Contact: 08/13/2012 Data Release Frequency: Quarterly

State and tribal registered storage tank lists

UST: Underground Storage Tank Database

Registered Underground Storage Tanks. UST's are regulated under Subtitle I of the Resource Conservation and Recovery Act (RCRA) and must be registered with the state department responsible for administering the UST program. Available information varies by state program.

Date of Government Version: 05/21/2012 Date Data Arrived at EDR: 05/22/2012 Date Made Active in Reports: 06/21/2012

Number of Days to Update: 30

Source: Department of Environmental Conservation

Telephone: 907-269-7504 Last EDR Contact: 05/22/2012

Next Scheduled EDR Contact: 09/03/2012 Data Release Frequency: Semi-Annually

AST: Regulated Aboveground Storage Tanks

The list covers "regulated" facilities with storage capacities above 10,000 barrels (or 5,000 barrels of crude).

Date of Government Version: 01/05/2005 Date Data Arrived at EDR: 01/06/2005 Date Made Active in Reports: 02/02/2005

Number of Days to Update: 27

Source: Department of Environmental Conservation

Telephone: 907-465-5231 Last EDR Contact: 06/04/2012

Next Scheduled EDR Contact: 09/17/2012

Data Release Frequency: Varies

INDIAN UST R9: Underground Storage Tanks on Indian Land

The Indian Underground Storage Tank (UST) database provides information about underground storage tanks on Indian land in EPA Region 9 (Arizona, California, Hawaii, Nevada, the Pacific Islands, and Tribal Nations).

Date of Government Version: 11/28/2011 Date Data Arrived at EDR: 11/29/2011 Date Made Active in Reports: 01/10/2012

Number of Days to Update: 42

Source: EPA Region 9 Telephone: 415-972-3368 Last EDR Contact: 04/30/2012

Next Scheduled EDR Contact: 08/13/2012 Data Release Frequency: Quarterly

INDIAN UST R8: Underground Storage Tanks on Indian Land

The Indian Underground Storage Tank (UST) database provides information about underground storage tanks on Indian land in EPA Region 8 (Colorado, Montana, North Dakota, South Dakota, Utah, Wyoming and 27 Tribal Nations).

Date of Government Version: 08/18/2011 Date Data Arrived at EDR: 08/19/2011 Date Made Active in Reports: 09/13/2011

Number of Days to Update: 25

Source: EPA Region 8 Telephone: 303-312-6137 Last EDR Contact: 04/30/2012

Next Scheduled EDR Contact: 08/13/2012 Data Release Frequency: Quarterly

INDIAN UST R7: Underground Storage Tanks on Indian Land

The Indian Underground Storage Tank (UST) database provides information about underground storage tanks on Indian land in EPA Region 7 (Iowa, Kansas, Missouri, Nebraska, and 9 Tribal Nations).

Date of Government Version: 02/07/2012 Date Data Arrived at EDR: 02/17/2012 Date Made Active in Reports: 05/15/2012

Number of Days to Update: 88

Source: EPA Region 7 Telephone: 913-551-7003 Last EDR Contact: 04/30/2012

Next Scheduled EDR Contact: 08/13/2012 Data Release Frequency: Varies

INDIAN UST R10: Underground Storage Tanks on Indian Land

The Indian Underground Storage Tank (UST) database provides information about underground storage tanks on Indian land in EPA Region 10 (Alaska, Idaho, Oregon, Washington, and Tribal Nations).

Date of Government Version: 02/01/2012 Date Data Arrived at EDR: 02/02/2012 Date Made Active in Reports: 05/15/2012

Number of Days to Update: 103

Source: EPA Region 10 Telephone: 206-553-2857 Last EDR Contact: 04/30/2012

Next Scheduled EDR Contact: 08/13/2012 Data Release Frequency: Quarterly

INDIAN UST R1: Underground Storage Tanks on Indian Land

The Indian Underground Storage Tank (UST) database provides information about underground storage tanks on Indian land in EPA Region 1 (Connecticut, Maine, Massachusetts, New Hampshire, Rhode Island, Vermont and ten Tribal Nations).

Date of Government Version: 10/01/2011 Date Data Arrived at EDR: 11/01/2011 Date Made Active in Reports: 11/11/2011

Number of Days to Update: 10

Source: EPA, Region 1 Telephone: 617-918-1313 Last EDR Contact: 05/01/2012

Next Scheduled EDR Contact: 08/13/2012 Data Release Frequency: Varies

INDIAN UST R4: Underground Storage Tanks on Indian Land

The Indian Underground Storage Tank (UST) database provides information about underground storage tanks on Indian land in EPA Region 4 (Alabama, Florida, Georgia, Kentucky, Mississippi, North Carolina, South Carolina, Tennessee and Tribal Nations)

Date of Government Version: 12/14/2011 Date Data Arrived at EDR: 12/15/2011 Date Made Active in Reports: 01/10/2012

Number of Days to Update: 26

Source: EPA Region 4 Telephone: 404-562-9424 Last EDR Contact: 04/30/2012

Next Scheduled EDR Contact: 08/13/2012 Data Release Frequency: Semi-Annually

INDIAN UST R6: Underground Storage Tanks on Indian Land

The Indian Underground Storage Tank (UST) database provides information about underground storage tanks on Indian land in EPA Region 6 (Louisiana, Arkansas, Oklahoma, New Mexico, Texas and 65 Tribes).

Date of Government Version: 05/10/2011 Date Data Arrived at EDR: 05/11/2011 Date Made Active in Reports: 06/14/2011

Number of Days to Update: 34

Source: EPA Region 6 Telephone: 214-665-7591 Last EDR Contact: 04/23/2012

Next Scheduled EDR Contact: 08/13/2012 Data Release Frequency: Semi-Annually

INDIAN UST R5: Underground Storage Tanks on Indian Land

The Indian Underground Storage Tank (UST) database provides information about underground storage tanks on Indian land in EPA Region 5 (Michigan, Minnesota and Wisconsin and Tribal Nations).

Date of Government Version: 02/28/2012 Date Data Arrived at EDR: 02/29/2012 Date Made Active in Reports: 05/15/2012

Number of Days to Update: 76

Source: EPA Region 5 Telephone: 312-886-6136 Last EDR Contact: 04/30/2012

Next Scheduled EDR Contact: 08/13/2012 Data Release Frequency: Varies

FEMA UST: Underground Storage Tank Listing

A listing of all FEMA owned underground storage tanks.

Date of Government Version: 01/01/2010 Date Data Arrived at EDR: 02/16/2010 Date Made Active in Reports: 04/12/2010

Number of Days to Update: 55

Source: FEMA

Telephone: 202-646-5797 Last EDR Contact: 04/10/2012

Next Scheduled EDR Contact: 07/30/2012 Data Release Frequency: Varies

State and tribal institutional control / engineering control registries

ENG CONTROLS: Engineering Controls Site Listing

A listing of sites with engineering controls in place included in the Contaminated Sites.

Date of Government Version: 05/11/2012 Date Data Arrived at EDR: 05/11/2012 Date Made Active in Reports: 05/21/2012

Number of Days to Update: 10

Source: Department of Environmental Conservation

Telephone: 907-451-2143 Last EDR Contact: 06/14/2012

Next Scheduled EDR Contact: 09/03/2012 Data Release Frequency: Quarterly

Inst Control: Contaminated Sites with Institutional Controls Contaminated sites that have institutional controls.

Date of Government Version: 05/11/2012 Date Data Arrived at EDR: 05/11/2012 Date Made Active in Reports: 05/21/2012

Number of Days to Update: 10

Source: Department of Environmental Conservation

Telephone: 907-451-2143 Last EDR Contact: 06/14/2012

Next Scheduled EDR Contact: 09/03/2012 Data Release Frequency: Semi-Annually

State and tribal voluntary cleanup sites

VCP: Voluntary Cleanup Program sites

Sites involved in the Voluntary Cleanup Program.

Date of Government Version: 06/04/2012 Date Data Arrived at EDR: 06/05/2012 Date Made Active in Reports: 06/21/2012

Number of Days to Update: 16

Source: Department of Environmental Conservation

Telephone: 907-451-2143 Last EDR Contact: 06/04/2012

Next Scheduled EDR Contact: 09/17/2012

Data Release Frequency: Varies

INDIAN VCP R7: Voluntary Cleanup Priority Lisitng

A listing of voluntary cleanup priority sites located on Indian Land located in Region 7.

Date of Government Version: 03/20/2008 Date Data Arrived at EDR: 04/22/2008 Date Made Active in Reports: 05/19/2008

Number of Days to Update: 27

Source: EPA, Region 7 Telephone: 913-551-7365 Last EDR Contact: 04/20/2009

Next Scheduled EDR Contact: 07/20/2009 Data Release Frequency: Varies

INDIAN VCP R1: Voluntary Cleanup Priority Listing

A listing of voluntary cleanup priority sites located on Indian Land located in Region 1.

Date of Government Version: 02/17/2012 Date Data Arrived at EDR: 04/03/2012 Date Made Active in Reports: 05/15/2012

Number of Days to Update: 42

Source: EPA, Region 1 Telephone: 617-918-1102 Last EDR Contact: 04/03/2012

Next Scheduled EDR Contact: 07/16/2012 Data Release Frequency: Varies

State and tribal Brownfields sites

BROWNFIELDS: Identified and/or Proposed Brownfields Sites

Brownfield properties are defined by U.S Environmental Protection Agency (EPA) as "real property, the expansion, redevelopment, or reuse of which may be complicated by the presence or potential presence of a hazardous substance, pollutant, or contamination." DEC is developing resources to assist eligible entities in Alaska in applying for EPA brownfields grants. The program also will provide technical assistance and perform some site assessments, The purpose of these assessments is to assist local redevelopment efforts on previously contaminated properties that are vacant or underused.

Date of Government Version: 05/11/2012 Date Data Arrived at EDR: 05/11/2012 Date Made Active in Reports: 05/21/2012

Number of Days to Update: 10

Source: Department of Environmental Conservation

Telephone: 907-451-2166 Last EDR Contact: 06/14/2012

Next Scheduled EDR Contact: 09/03/2012 Data Release Frequency: Varies

ADDITIONAL ENVIRONMENTAL RECORDS

Local Brownfield lists

US BROWNFIELDS: A Listing of Brownfields Sites

Brownfields are real property, the expansion, redevelopment, or reuse of which may be complicated by the presence or potential presence of a hazardous substance, pollutant, or contaminant. Cleaning up and reinvesting in these properties takes development pressures off of undeveloped, open land, and both improves and protects the environment. Assessment, Cleanup and Redevelopment Exchange System (ACRES) stores information reported by EPA Brownfields grant recipients on brownfields properties assessed or cleaned up with grant funding as well as information on Targeted Brownfields Assessments performed by EPA Regions. A listing of ACRES Brownfield sites is obtained from Cleanups in My Community. Cleanups in My Community provides information on Brownfields properties for which information is reported back to EPA, as well as areas served by Brownfields grant programs.

Date of Government Version: 06/27/2011 Date Data Arrived at EDR: 06/27/2011 Date Made Active in Reports: 09/13/2011

Number of Days to Update: 78

Source: Environmental Protection Agency

Telephone: 202-566-2777 Last EDR Contact: 04/03/2012

Next Scheduled EDR Contact: 07/09/2012 Data Release Frequency: Semi-Annually

Local Lists of Landfill / Solid Waste Disposal Sites

ODI: Open Dump Inventory

An open dump is defined as a disposal facility that does not comply with one or more of the Part 257 or Part 258 Subtitle D Criteria.

Date of Government Version: 06/30/1985 Date Data Arrived at EDR: 08/09/2004 Date Made Active in Reports: 09/17/2004

Number of Days to Update: 39

Source: Environmental Protection Agency

Telephone: 800-424-9346 Last EDR Contact: 06/09/2004 Next Scheduled EDR Contact: N/A

Data Release Frequency: No Update Planned

DEBRIS REGION 9: Torres Martinez Reservation Illegal Dump Site Locations

A listing of illegal dump sites location on the Torres Martinez Indian Reservation located in eastern Riverside County and northern Imperial County, California.

Date of Government Version: 01/12/2009 Date Data Arrived at EDR: 05/07/2009 Date Made Active in Reports: 09/21/2009

Number of Days to Update: 137

Source: EPA, Region 9 Telephone: 415-947-4219 Last EDR Contact: 06/01/2012

Next Scheduled EDR Contact: 10/08/2012
Data Release Frequency: No Update Planned

SWRCY: Recycling Facilities

A listing of Recycling centers in the state of Alaska.

Date of Government Version: 04/02/2012 Date Data Arrived at EDR: 04/03/2012 Date Made Active in Reports: 04/25/2012

Number of Days to Update: 22

Source: Department of Environmental Conservation

Telephone: 907-269-7802 Last EDR Contact: 04/02/2012

Next Scheduled EDR Contact: 07/16/2012 Data Release Frequency: Varies

INDIAN ODI: Report on the Status of Open Dumps on Indian Lands

Location of open dumps on Indian land.

Date of Government Version: 12/31/1998 Date Data Arrived at EDR: 12/03/2007 Date Made Active in Reports: 01/24/2008

Number of Days to Update: 52

Source: Environmental Protection Agency

Telephone: 703-308-8245 Last EDR Contact: 05/07/2012

Next Scheduled EDR Contact: 08/20/2012 Data Release Frequency: Varies

Local Lists of Hazardous waste / Contaminated Sites

US CDL: Clandestine Drug Labs

A listing of clandestine drug lab locations. The U.S. Department of Justice ("the Department") provides this web site as a public service. It contains addresses of some locations where law enforcement agencies reported they found chemicals or other items that indicated the presence of either clandestine drug laboratories or dumpsites. In most cases, the source of the entries is not the Department, and the Department has not verified the entry and does not guarantee its accuracy. Members of the public must verify the accuracy of all entries by, for example, contacting local law enforcement and local health departments.

Date of Government Version: 02/02/2012 Date Data Arrived at EDR: 03/13/2012 Date Made Active in Reports: 06/14/2012

Number of Days to Update: 93

Source: Drug Enforcement Administration

Telephone: 202-307-1000 Last EDR Contact: 06/04/2012

Next Scheduled EDR Contact: 09/17/2012 Data Release Frequency: Quarterly

CDL: Illegal Drug Manufacturing Sites

A list of properties that have been determined to be illegal drug manufacturing sites.

Date of Government Version: 05/21/2012 Date Data Arrived at EDR: 05/22/2012 Date Made Active in Reports: 06/21/2012

Number of Days to Update: 30

Source: Department of Environmental Conservation

Telephone: 907-269-7543 Last EDR Contact: 05/22/2012

Next Scheduled EDR Contact: 09/03/2012 Data Release Frequency: Varies

US HIST CDL: National Clandestine Laboratory Register

A listing of clandestine drug lab locations. The U.S. Department of Justice ("the Department") provides this web site as a public service. It contains addresses of some locations where law enforcement agencies reported they found chemicals or other items that indicated the presence of either clandestine drug laboratories or dumpsites. In most cases, the source of the entries is not the Department, and the Department has not verified the entry and does not guarantee its accuracy. Members of the public must verify the accuracy of all entries by, for example, contacting local law enforcement and local health departments.

Date of Government Version: 09/01/2007 Date Data Arrived at EDR: 11/19/2008 Date Made Active in Reports: 03/30/2009

Number of Days to Update: 131

Source: Drug Enforcement Administration

Telephone: 202-307-1000 Last EDR Contact: 03/23/2009

Next Scheduled EDR Contact: 06/22/2009
Data Release Frequency: No Update Planned

Local Land Records

LIENS 2: CERCLA Lien Information

A Federal CERCLA ('Superfund') lien can exist by operation of law at any site or property at which EPA has spent Superfund monies. These monies are spent to investigate and address releases and threatened releases of contamination. CERCLIS provides information as to the identity of these sites and properties.

Date of Government Version: 02/16/2012 Date Data Arrived at EDR: 03/26/2012 Date Made Active in Reports: 06/14/2012

Number of Days to Update: 80

Source: Environmental Protection Agency

Telephone: 202-564-6023 Last EDR Contact: 04/30/2012

Next Scheduled EDR Contact: 08/13/2012

Data Release Frequency: Varies

LUCIS: Land Use Control Information System

LUCIS contains records of land use control information pertaining to the former Navy Base Realignment and Closure properties.

Date of Government Version: 12/09/2005 Date Data Arrived at EDR: 12/11/2006 Date Made Active in Reports: 01/11/2007

Number of Days to Update: 31

Source: Department of the Navy Telephone: 843-820-7326 Last EDR Contact: 05/21/2012

Next Scheduled EDR Contact: 09/03/2012 Data Release Frequency: Varies

Records of Emergency Release Reports

HMIRS: Hazardous Materials Information Reporting System

Hazardous Materials Incident Report System. HMIRS contains hazardous material spill incidents reported to DOT.

Date of Government Version: 04/01/2012 Date Data Arrived at EDR: 04/03/2012 Date Made Active in Reports: 06/14/2012

Number of Days to Update: 72

Source: U.S. Department of Transportation

Telephone: 202-366-4555 Last EDR Contact: 04/03/2012

Next Scheduled EDR Contact: 07/16/2012 Data Release Frequency: Annually

SPILLS: Spills Database

Oil and hazardous substance releases to be reported to the Department of Environmental Conservation.

Date of Government Version: 04/23/2012 Date Data Arrived at EDR: 06/04/2012 Date Made Active in Reports: 06/13/2012

Number of Days to Update: 9

Source: Department of Environmental Conservation

Telephone: 907-465-5242 Last EDR Contact: 04/17/2012

Next Scheduled EDR Contact: 07/23/2012 Data Release Frequency: Semi-Annually

Other Ascertainable Records

RCRA-NonGen: RCRA - Non Generators

RCRAInfo is EPA's comprehensive information system, providing access to data supporting the Resource Conservation and Recovery Act (RCRA) of 1976 and the Hazardous and Solid Waste Amendments (HSWA) of 1984. The database includes selective information on sites which generate, transport, store, treat and/or dispose of hazardous waste as defined by the Resource Conservation and Recovery Act (RCRA). Non-Generators do not presently generate hazardous waste.

Date of Government Version: 03/15/2012 Date Data Arrived at EDR: 04/04/2012 Date Made Active in Reports: 05/15/2012

Number of Days to Update: 41

Source: Environmental Protection Agency

Telephone: (206) 553-1200 Last EDR Contact: 04/04/2012

Next Scheduled EDR Contact: 07/16/2012 Data Release Frequency: Varies

DOT OPS: Incident and Accident Data

Department of Transporation, Office of Pipeline Safety Incident and Accident data.

Date of Government Version: 07/29/2011 Date Data Arrived at EDR: 08/09/2011 Date Made Active in Reports: 11/11/2011

Number of Days to Update: 94

Source: Department of Transporation, Office of Pipeline Safety

Telephone: 202-366-4595 Last EDR Contact: 05/08/2012

Next Scheduled EDR Contact: 08/20/2012 Data Release Frequency: Varies

DOD: Department of Defense Sites

This data set consists of federally owned or administered lands, administered by the Department of Defense, that have any area equal to or greater than 640 acres of the United States, Puerto Rico, and the U.S. Virgin Islands.

Date of Government Version: 12/31/2005 Date Data Arrived at EDR: 11/10/2006 Date Made Active in Reports: 01/11/2007

Number of Days to Update: 62

Source: USGS

Telephone: 888-275-8747 Last EDR Contact: 04/16/2012

Next Scheduled EDR Contact: 07/30/2012 Data Release Frequency: Semi-Annually

FUDS: Formerly Used Defense Sites

The listing includes locations of Formerly Used Defense Sites properties where the US Army Corps of Engineers is actively working or will take necessary cleanup actions.

Date of Government Version: 12/31/2009 Date Data Arrived at EDR: 08/12/2010 Date Made Active in Reports: 12/02/2010

Number of Days to Update: 112

Source: U.S. Army Corps of Engineers

Telephone: 202-528-4285 Last EDR Contact: 06/11/2012

Next Scheduled EDR Contact: 09/24/2012 Data Release Frequency: Varies

CONSENT: Superfund (CERCLA) Consent Decrees

Major legal settlements that establish responsibility and standards for cleanup at NPL (Superfund) sites. Released periodically by United States District Courts after settlement by parties to litigation matters.

Date of Government Version: 12/01/2011 Date Data Arrived at EDR: 01/25/2012 Date Made Active in Reports: 03/01/2012

Number of Days to Update: 36

Source: Department of Justice, Consent Decree Library

Telephone: Varies

Last EDR Contact: 04/02/2012

Next Scheduled EDR Contact: 07/16/2012 Data Release Frequency: Varies

ROD: Records Of Decision

Record of Decision. ROD documents mandate a permanent remedy at an NPL (Superfund) site containing technical and health information to aid in the cleanup.

Date of Government Version: 02/27/2012 Date Data Arrived at EDR: 03/14/2012 Date Made Active in Reports: 06/14/2012

Number of Days to Update: 92

Source: EPA

Telephone: 703-416-0223 Last EDR Contact: 06/13/2012

Next Scheduled EDR Contact: 09/24/2012 Data Release Frequency: Annually

UMTRA: Uranium Mill Tailings Sites

Uranium ore was mined by private companies for federal government use in national defense programs. When the mills shut down, large piles of the sand-like material (mill tailings) remain after uranium has been extracted from the ore. Levels of human exposure to radioactive materials from the piles are low; however, in some cases tailings were used as construction materials before the potential health hazards of the tailings were recognized.

Date of Government Version: 09/14/2010 Date Data Arrived at EDR: 10/07/2011 Date Made Active in Reports: 03/01/2012

Number of Days to Update: 146

Source: Department of Energy Telephone: 505-845-0011 Last EDR Contact: 05/29/2012

Next Scheduled EDR Contact: 09/10/2012

Data Release Frequency: Varies

MINES: Mines Master Index File

Contains all mine identification numbers issued for mines active or opened since 1971. The data also includes violation information.

Date of Government Version: 08/18/2011 Date Data Arrived at EDR: 09/08/2011 Date Made Active in Reports: 09/29/2011

Number of Days to Update: 21

Source: Department of Labor, Mine Safety and Health Administration

Telephone: 303-231-5959 Last EDR Contact: 06/05/2012

Next Scheduled EDR Contact: 09/17/2012 Data Release Frequency: Semi-Annually

TRIS: Toxic Chemical Release Inventory System

Toxic Release Inventory System. TRIS identifies facilities which release toxic chemicals to the air, water and land in reportable quantities under SARA Title III Section 313.

Date of Government Version: 12/31/2009 Date Data Arrived at EDR: 09/01/2011 Date Made Active in Reports: 01/10/2012

Number of Days to Update: 131

Source: EPA

Telephone: 202-566-0250 Last EDR Contact: 05/29/2012

Next Scheduled EDR Contact: 09/10/2012 Data Release Frequency: Annually

TSCA: Toxic Substances Control Act

Toxic Substances Control Act. TSCA identifies manufacturers and importers of chemical substances included on the TSCA Chemical Substance Inventory list. It includes data on the production volume of these substances by plant site.

Date of Government Version: 12/31/2006 Date Data Arrived at EDR: 09/29/2010 Date Made Active in Reports: 12/02/2010

Number of Days to Update: 64

Source: EPA

Telephone: 202-260-5521 Last EDR Contact: 03/28/2012

Next Scheduled EDR Contact: 07/09/2012 Data Release Frequency: Every 4 Years

FTTS: FIFRA/ TSCA Tracking System - FIFRA (Federal Insecticide, Fungicide, & Rodenticide Act)/TSCA (Toxic Substances Control Act) FTTS tracks administrative cases and pesticide enforcement actions and compliance activities related to FIFRA, TSCA and EPCRA (Emergency Planning and Community Right-to-Know Act). To maintain currency, EDR contacts the Agency on a quarterly basis.

Date of Government Version: 04/09/2009 Date Data Arrived at EDR: 04/16/2009 Date Made Active in Reports: 05/11/2009

Number of Days to Update: 25

Source: EPA/Office of Prevention, Pesticides and Toxic Substances

Telephone: 202-566-1667 Last EDR Contact: 05/23/2012

Next Scheduled EDR Contact: 09/10/2012 Data Release Frequency: Quarterly

FTTS INSP: FIFRA/ TSCA Tracking System - FIFRA (Federal Insecticide, Fungicide, & Rodenticide Act)/TSCA (Toxic Substances Control Act)
A listing of FIFRA/TSCA Tracking System (FTTS) inspections and enforcements.

Date of Government Version: 04/09/2009 Date Data Arrived at EDR: 04/16/2009 Date Made Active in Reports: 05/11/2009

Number of Days to Update: 25

Source: EPA

Telephone: 202-566-1667 Last EDR Contact: 05/23/2012

Next Scheduled EDR Contact: 09/10/2012 Data Release Frequency: Quarterly

HIST FTTS: FIFRA/TSCA Tracking System Administrative Case Listing

A complete administrative case listing from the FIFRA/TSCA Tracking System (FTTS) for all ten EPA regions. The information was obtained from the National Compliance Database (NCDB). NCDB supports the implementation of FIFRA (Federal Insecticide, Fungicide, and Rodenticide Act) and TSCA (Toxic Substances Control Act). Some EPA regions are now closing out records. Because of that, and the fact that some EPA regions are not providing EPA Headquarters with updated records, it was decided to create a HIST FTTS database. It included records that may not be included in the newer FTTS database updates. This database is no longer updated.

Date of Government Version: 10/19/2006 Date Data Arrived at EDR: 03/01/2007 Date Made Active in Reports: 04/10/2007

Number of Days to Update: 40

Source: Environmental Protection Agency

Telephone: 202-564-2501 Last EDR Contact: 12/17/2007

Next Scheduled EDR Contact: 03/17/2008 Data Release Frequency: No Update Planned

HIST FTTS INSP: FIFRA/TSCA Tracking System Inspection & Enforcement Case Listing

A complete inspection and enforcement case listing from the FIFRA/TSCA Tracking System (FTTS) for all ten EPA regions. The information was obtained from the National Compliance Database (NCDB). NCDB supports the implementation of FIFRA (Federal Insecticide, Fungicide, and Rodenticide Act) and TSCA (Toxic Substances Control Act). Some EPA regions are now closing out records. Because of that, and the fact that some EPA regions are not providing EPA Headquarters with updated records, it was decided to create a HIST FTTS database. It included records that may not be included in the newer FTTS database updates. This database is no longer updated.

Date of Government Version: 10/19/2006 Date Data Arrived at EDR: 03/01/2007 Date Made Active in Reports: 04/10/2007

Number of Days to Update: 40

Source: Environmental Protection Agency

Telephone: 202-564-2501 Last EDR Contact: 12/17/2008

Next Scheduled EDR Contact: 03/17/2008 Data Release Frequency: No Update Planned

SSTS: Section 7 Tracking Systems

Section 7 of the Federal Insecticide, Fungicide and Rodenticide Act, as amended (92 Stat. 829) requires all registered pesticide-producing establishments to submit a report to the Environmental Protection Agency by March 1st each year. Each establishment must report the types and amounts of pesticides, active ingredients and devices being produced, and those having been produced and sold or distributed in the past year.

Date of Government Version: 12/31/2009 Date Data Arrived at EDR: 12/10/2010 Date Made Active in Reports: 02/25/2011

Number of Days to Update: 77

Source: EPA

Telephone: 202-564-4203 Last EDR Contact: 04/30/2012

Next Scheduled EDR Contact: 08/13/2012 Data Release Frequency: Annually

ICIS: Integrated Compliance Information System

The Integrated Compliance Information System (ICIS) supports the information needs of the national enforcement and compliance program as well as the unique needs of the National Pollutant Discharge Elimination System (NPDES) program

Date of Government Version: 07/20/2011 Date Data Arrived at EDR: 11/10/2011 Date Made Active in Reports: 01/10/2012

Number of Days to Update: 61

Source: Environmental Protection Agency

Telephone: 202-564-5088 Last EDR Contact: 06/21/2012

Next Scheduled EDR Contact: 10/08/2012 Data Release Frequency: Quarterly

PADS: PCB Activity Database System

PCB Activity Database. PADS Identifies generators, transporters, commercial storers and/or brokers and disposers of PCB's who are required to notify the EPA of such activities.

Date of Government Version: 11/01/2010 Date Data Arrived at EDR: 11/10/2010 Date Made Active in Reports: 02/16/2011

Number of Days to Update: 98

Source: EPA

Telephone: 202-566-0500 Last EDR Contact: 04/17/2012

Next Scheduled EDR Contact: 07/30/2012 Data Release Frequency: Annually

MLTS: Material Licensing Tracking System

MLTS is maintained by the Nuclear Regulatory Commission and contains a list of approximately 8,100 sites which possess or use radioactive materials and which are subject to NRC licensing requirements. To maintain currency, EDR contacts the Agency on a quarterly basis.

Date of Government Version: 06/21/2011 Date Data Arrived at EDR: 07/15/2011 Date Made Active in Reports: 09/13/2011

Number of Days to Update: 60

Source: Nuclear Regulatory Commission

Telephone: 301-415-7169 Last EDR Contact: 06/11/2012

Next Scheduled EDR Contact: 09/24/2012 Data Release Frequency: Quarterly

RADINFO: Radiation Information Database

The Radiation Information Database (RADINFO) contains information about facilities that are regulated by U.S. Environmental Protection Agency (EPA) regulations for radiation and radioactivity.

Date of Government Version: 01/10/2012 Date Data Arrived at EDR: 01/12/2012 Date Made Active in Reports: 03/01/2012

Number of Days to Update: 49

Source: Environmental Protection Agency

Telephone: 202-343-9775 Last EDR Contact: 04/10/2012

Next Scheduled EDR Contact: 07/23/2012 Data Release Frequency: Quarterly

FINDS: Facility Index System/Facility Registry System

Facility Index System. FINDS contains both facility information and 'pointers' to other sources that contain more detail. EDR includes the following FINDS databases in this report: PCS (Permit Compliance System), AIRS (Aerometric Information Retrieval System), DOCKET (Enforcement Docket used to manage and track information on civil judicial enforcement cases for all environmental statutes), FURS (Federal Underground Injection Control), C-DOCKET (Criminal Docket System used to track criminal enforcement actions for all environmental statutes), FFIS (Federal Facilities Information System), STATE (State Environmental Laws and Statutes), and PADS (PCB Activity Data System).

Date of Government Version: 10/23/2011 Date Data Arrived at EDR: 12/13/2011 Date Made Active in Reports: 03/01/2012

Number of Days to Update: 79

Source: EPA

Telephone: (206) 553-1200 Last EDR Contact: 06/12/2012

Next Scheduled EDR Contact: 09/24/2012 Data Release Frequency: Quarterly

RAATS: RCRA Administrative Action Tracking System

RCRA Administration Action Tracking System. RAATS contains records based on enforcement actions issued under RCRA pertaining to major violators and includes administrative and civil actions brought by the EPA. For administration actions after September 30, 1995, data entry in the RAATS database was discontinued. EPA will retain a copy of the database for historical records. It was necessary to terminate RAATS because a decrease in agency resources made it impossible to continue to update the information contained in the database.

Date of Government Version: 04/17/1995 Date Data Arrived at EDR: 07/03/1995 Date Made Active in Reports: 08/07/1995

Number of Days to Update: 35

Source: EPA

Telephone: 202-564-4104 Last EDR Contact: 06/02/2008

Next Scheduled EDR Contact: 09/01/2008

Data Release Frequency: No Update Planned

BRS: Biennial Reporting System

The Biennial Reporting System is a national system administered by the EPA that collects data on the generation and management of hazardous waste. BRS captures detailed data from two groups: Large Quantity Generators (LQG) and Treatment, Storage, and Disposal Facilities.

Date of Government Version: 12/31/2009 Date Data Arrived at EDR: 03/01/2011 Date Made Active in Reports: 05/02/2011

Number of Days to Update: 62

Source: EPA/NTIS Telephone: 800-424-9346 Last EDR Contact: 06/01/2012

Next Scheduled EDR Contact: 09/10/2012 Data Release Frequency: Biennially

UIC: UIC Information

A listing of underground injection control wells.

Date of Government Version: 06/11/2012 Date Data Arrived at EDR: 06/12/2012 Date Made Active in Reports: 06/21/2012

Number of Days to Update: 9

Source: Oil & Gas Conservation Commission

Telephone: 907-793-1224 Last EDR Contact: 06/12/2012

Next Scheduled EDR Contact: 09/24/2012 Data Release Frequency: Quarterly

DRYCLEANERS: Drycleaner Facility Listing
A listing of drycleaning facilities in Alaska.

Date of Government Version: 02/15/2006 Date Data Arrived at EDR: 02/16/2006 Date Made Active in Reports: 03/15/2006

Number of Days to Update: 27

Source: Department of Environmental Conservation

Telephone: 907-269-7577 Last EDR Contact: 04/02/2012

Next Scheduled EDR Contact: 07/16/2012 Data Release Frequency: No Update Planned

NPDES: Wastwater Discharge Permit Listing
A listing of permitted wastewater facilities.

Date of Government Version: 03/26/2012 Date Data Arrived at EDR: 03/26/2012 Date Made Active in Reports: 04/25/2012

Number of Days to Update: 30

Source: Department of Environmental Conservation

Telephone: 907-465-5480 Last EDR Contact: 12/27/2011

Next Scheduled EDR Contact: 04/09/2012 Data Release Frequency: Varies

AIRS: AIRS Facility Listing

A listing of permitted airs facilities.

Date of Government Version: 04/10/2012 Date Data Arrived at EDR: 04/11/2012 Date Made Active in Reports: 04/25/2012

Number of Days to Update: 14

Source: Department of Environmental Conservation

Telephone: 907-451-2103 Last EDR Contact: 04/10/2012

Next Scheduled EDR Contact: 07/30/2012 Data Release Frequency: Varies

INDIAN RESERV: Indian Reservations

This map layer portrays Indian administered lands of the United States that have any area equal to or greater

than 640 acres.

Date of Government Version: 12/31/2005 Date Data Arrived at EDR: 12/08/2006 Date Made Active in Reports: 01/11/2007

Number of Days to Update: 34

Source: USGS

Telephone: 202-208-3710 Last EDR Contact: 04/16/2012

Next Scheduled EDR Contact: 07/30/2012 Data Release Frequency: Semi-Annually

SCRD DRYCLEANERS: State Coalition for Remediation of Drycleaners Listing

The State Coalition for Remediation of Drycleaners was established in 1998, with support from the U.S. EPA Office of Superfund Remediation and Technology Innovation. It is comprised of representatives of states with established drycleaner remediation programs. Currently the member states are Alabama, Connecticut, Florida, Illinois, Kansas,

Minnesota, Missouri, North Carolina, Oregon, South Carolina, Tennessee, Texas, and Wisconsin.

Date of Government Version: 03/07/2011 Date Data Arrived at EDR: 03/09/2011 Date Made Active in Reports: 05/02/2011

Number of Days to Update: 54

Source: Environmental Protection Agency

Telephone: 615-532-8599 Last EDR Contact: 04/23/2012

Next Scheduled EDR Contact: 08/06/2012

Data Release Frequency: Varies

FEDLAND: Federal and Indian Lands

Federally and Indian administrated lands of the United States. Lands included are administrated by: Army Corps of Engineers, Bureau of Reclamation, National Wild and Scenic River, National Wildlife Refuge, Public Domain Land, Wilderness, Wilderness Study Area, Wildlife Management Area, Bureau of Indian Affairs, Bureau of Land Management,

Department of Justice, Forest Service, Fish and Wildlife Service, National Park Service.

Date of Government Version: 12/31/2005 Date Data Arrived at EDR: 02/06/2006 Date Made Active in Reports: 01/11/2007

Number of Days to Update: 339

Source: U.S. Geological Survey Telephone: 888-275-8747 Last EDR Contact: 04/16/2012

Next Scheduled EDR Contact: 07/30/2012

Data Release Frequency: N/A

FINANCIAL ASSURANCE 2: Financial Assurance Information Listing

Financial Assurance information for solid waste facilities. Financial assurance is intended to ensure that resources are available to pay for the cost of closure, post-closure care, and corrective measures if the owner or operator of a regulated facility is unable or unwilling to pay.

Date of Government Version: 04/24/2007 Date Data Arrived at EDR: 04/26/2007 Date Made Active in Reports: 05/14/2007

Number of Days to Update: 18

Source: Department of Environmental Conservation

Telephone: 907-269-7802 Last EDR Contact: 04/02/2012

Next Scheduled EDR Contact: 07/16/2012 Data Release Frequency: Varies

PCB TRANSFORMER: PCB Transformer Registration Database

The database of PCB transformer registrations that includes all PCB registration submittals.

Date of Government Version: 02/01/2011 Date Data Arrived at EDR: 10/19/2011 Date Made Active in Reports: 01/10/2012

Number of Days to Update: 83

Source: Environmental Protection Agency

Telephone: 202-566-0517 Last EDR Contact: 05/04/2012

Next Scheduled EDR Contact: 08/13/2012 Data Release Frequency: Varies

COAL ASH EPA: Coal Combustion Residues Surface Impoundments List

A listing of coal combustion residues surface impoundments with high hazard potential ratings.

Date of Government Version: 08/17/2010 Date Data Arrived at EDR: 01/03/2011 Date Made Active in Reports: 03/21/2011

Number of Days to Update: 77

Source: Environmental Protection Agency

Telephone: N/A

Last EDR Contact: 06/12/2012

Next Scheduled EDR Contact: 09/24/2012 Data Release Frequency: Varies

COAL ASH: Coal Ash Disposal Sites

A listing of coal ash disposal site locations.

Date of Government Version: 04/04/2011 Date Data Arrived at EDR: 04/05/2011 Date Made Active in Reports: 05/03/2011

Number of Days to Update: 28

Source: Department of Environmental Conservation

Telephone: 907-451-2135 Last EDR Contact: 04/02/2012

Next Scheduled EDR Contact: 07/16/2012

Data Release Frequency: Varies

EPA WATCH LIST: EPA WATCH LIST

EPA maintains a "Watch List" to facilitate dialogue between EPA, state and local environmental agencies on enforcement matters relating to facilities with alleged violations identified as either significant or high priority. Being on the Watch List does not mean that the facility has actually violated the law only that an investigation by EPA or a state or local environmental agency has led those organizations to allege that an unproven violation has in fact occurred. Being on the Watch List does not represent a higher level of concern regarding the alleged violations that were detected, but instead indicates cases requiring additional dialogue between EPA, state and local agencies - primarily because of the length of time the alleged violation has gone unaddressed or unresolved.

Date of Government Version: 03/31/2012 Date Data Arrived at EDR: 05/17/2012 Date Made Active in Reports: 06/14/2012

Number of Days to Update: 28

Source: Environmental Protection Agency

Telephone: 617-520-3000 Last EDR Contact: 05/15/2012

Next Scheduled EDR Contact: 08/27/2012 Data Release Frequency: Quarterly

2020 CORRECTIVE ACTION: 2020 Corrective Action Program List

This RCRA cleanup baseline includes facilities expected to need corrective action.

Date of Government Version: 11/11/2011 Date Data Arrived at EDR: 05/18/2012 Date Made Active in Reports: 05/25/2012

Number of Days to Update: 7

Source: Environmental Protection Agency

Telephone: 703-308-4044 Last EDR Contact: 05/18/2012

Next Scheduled EDR Contact: 08/27/2012 Data Release Frequency: Varies

COAL ASH DOE: Sleam-Electric Plan Operation Data

A listing of power plants that store ash in surface ponds.

Date of Government Version: 12/31/2005 Date Data Arrived at EDR: 08/07/2009 Date Made Active in Reports: 10/22/2009

Number of Days to Update: 76

Source: Department of Energy Telephone: 202-586-8719 Last EDR Contact: 04/16/2012

Next Scheduled EDR Contact: 07/30/2012 Data Release Frequency: Varies

FINANCIAL ASSURANCE 1: Financial Assurance Information Listing

Financial assurance information for underground storage tank facilities. Financial assurance is intended to ensure that resources are available to pay for the cost of closure, post-closure care, and corrective measures if the owner or operator of a regulated facility is unable or unwilling to pay.

Date of Government Version: 05/21/2012 Date Data Arrived at EDR: 05/22/2012 Date Made Active in Reports: 06/21/2012

Number of Days to Update: 30

Source: Department of Environmental Conservation

Telephone: 907-269-8149 Last EDR Contact: 05/22/2012

Next Scheduled EDR Contact: 09/03/2012 Data Release Frequency: Quarterly

EDR PROPRIETARY RECORDS

EDR Proprietary Records

Manufactured Gas Plants: EDR Proprietary Manufactured Gas Plants

The EDR Proprietary Manufactured Gas Plant Database includes records of coal gas plants (manufactured gas plants) compiled by EDR's researchers. Manufactured gas sites were used in the United States from the 1800's to 1950's to produce a gas that could be distributed and used as fuel. These plants used whale oil, rosin, coal, or a mixture of coal, oil, and water that also produced a significant amount of waste. Many of the byproducts of the gas production, such as coal tar (oily waste containing volatile and non-volatile chemicals), sludges, oils and other compounds are potentially hazardous to human health and the environment. The byproduct from this process was frequently disposed of directly at the plant site and can remain or spread slowly, serving as a continuous source of soil and groundwater contamination.

Date of Government Version: N/A Source: EDR, Inc.
Date Data Arrived at EDR: N/A Telephone: N/A
Date Made Active in Reports: N/A Last EDR Contact: N/A

Number of Days to Update: N/A Next Scheduled EDR Contact: N/A

Data Release Frequency: No Update Planned

OTHER DATABASE(S)

Depending on the geographic area covered by this report, the data provided in these specialty databases may or may not be complete. For example, the existence of wetlands information data in a specific report does not mean that all wetlands in the area covered by the report are included. Moreover, the absence of any reported wetlands information does not necessarily mean that wetlands do not exist in the area covered by the report.

NY MANIFEST: Facility and Manifest Data

Manifest is a document that lists and tracks hazardous waste from the generator through transporters to a TSD facility.

Date of Government Version: 05/01/2012 Date Data Arrived at EDR: 05/09/2012 Date Made Active in Reports: 06/14/2012

Number of Days to Update: 36

Source: Department of Environmental Conservation

Telephone: 518-402-8651 Last EDR Contact: 05/09/2012

Next Scheduled EDR Contact: 08/20/2012 Data Release Frequency: Annually

Oil/Gas Pipelines: This data was obtained by EDR from the USGS in 1994. It is referred to by USGS as GeoData Digital Line Graphs from 1:100,000-Scale Maps. It was extracted from the transportation category including some oil, but primarily gas pipelines.

Electric Power Transmission Line Data Source: Rextag Strategies Corp. Telephone: (281) 769-2247

U.S. Electric Transmission and Power Plants Systems Digital GIS Data

Sensitive Receptors: There are individuals deemed sensitive receptors due to their fragile immune systems and special sensitivity to environmental discharges. These sensitive receptors typically include the elderly, the sick, and children. While the location of all sensitive receptors cannot be determined, EDR indicates those buildings and facilities - schools, daycares, hospitals, medical centers, and nursing homes - where individuals who are sensitive receptors are likely to be located.

AHA Hospitals:

Source: American Hospital Association, Inc.

Telephone: 312-280-5991

The database includes a listing of hospitals based on the American Hospital Association's annual survey of hospitals.

Medical Centers: Provider of Services Listing

Source: Centers for Medicare & Medicaid Services

Telephone: 410-786-3000

A listing of hospitals with Medicare provider number, produced by Centers of Medicare & Medicaid Services,

a federal agency within the U.S. Department of Health and Human Services.

Nursing Homes

Source: National Institutes of Health

Telephone: 301-594-6248

Information on Medicare and Medicaid certified nursing homes in the United States.

Public Schools

Source: National Center for Education Statistics

Telephone: 202-502-7300

The National Center for Education Statistics' primary database on elementary

and secondary public education in the United States. It is a comprehensive, annual, national statistical database of all public elementary and secondary schools and school districts, which contains data that are

comparable across all states.

Private Schools

Source: National Center for Education Statistics

Telephone: 202-502-7300

The National Center for Education Statistics' primary database on private school locations in the United States.

Daycare Centers: Child Care Facilities Database

Source: Department of Education & Early Development

Telephone: 907-465-2800

Flood Zone Data: This data, available in select counties across the country, was obtained by EDR in 2003 & 2011 from the Federal Emergency Management Agency (FEMA). Data depicts 100-year and 500-year flood zones as defined by FEMA.

NWI: National Wetlands Inventory. This data, available in select counties across the country, was obtained by EDR in 2002 and 2005 from the U.S. Fish and Wildlife Service.

State Wetlands Data: Wetlands Inventory Data Source: Department of Fish & Game

Telephone: 907-465-4100

Scanned Digital USGS 7.5' Topographic Map (DRG)

Source: United States Geologic Survey

A digital raster graphic (DRG) is a scanned image of a U.S. Geological Survey topographic map. The map images are made by scanning published paper maps on high-resolution scanners. The raster image is georeferenced and fit to the Universal Transverse Mercator (UTM) projection.

STREET AND ADDRESS INFORMATION

© 2010 Tele Atlas North America, Inc. All rights reserved. This material is proprietary and the subject of copyright protection and other intellectual property rights owned by or licensed to Tele Atlas North America, Inc. The use of this material is subject to the terms of a license agreement. You will be held liable for any unauthorized copying or disclosure of this material.

APPENDIX D Resumes of Environmental Professionals



ENVIRONMENTAL ENGINEERING, HEALTH & SAFETY

ORTECH Inchorage: 3105 Lakeshore Dr, Ste A106, 99517 907.222.2445 Fax: 222.0915 Juneau: 119 Seward Street, Suite #10, 99801 907.586.6813 Fax: 586.6819 Fairbanks: 2400 College Rd, 99709 907.452.5688 Fax: 452.5694 info@nortechengr.com www.nortechengr.com

Jason J. Ginter

Chemist

EDUCATION

B.S. Chemistry, University of Buffalo, 1994

CERTIFICATES AND LICENSES

- EPA Method 9 Visible Emissions Certification
- OSHA Hazardous Waste Operations, Planning and Emergency Response
- RCRA HazMat Transportation
- Water and Wastewater Treatment Operator Grade 1
- HAZWOPER

EXPERIENCE AND QUALIFICATIONS

Environmental Chemist: contaminated site assessments; environmental investigations, audits and assessments; contaminated site remediation; groundwater monitoring well design and installation; design and implementation of sampling plans; underground storage tank closures and assessments license #534.

Chemist: operated automated anodize line, performed all product inspections, operated and monitored all environmental systems, performed all chemical analysis relating to anodize process and environmental issues, managed all records relating to product quality, chemical concerns and environmental functions of facility.

Environmental Technician: installed soil and groundwater remediation systems, geotechnical and exploratory drilling, and operated heavy equipment.

Laboratory Technician: provided services including: Analyzing chemical samples using wet titrimetry and inductively coupled plasma spectraphotometry, and was the assistant waste treatment operator.

Recovery Technician: took samples, categorized and disposed of hazardous waste at numerous EPA Superfund sites across the Lower 48.



ENVIRONMENTAL ENGINEERING, HEALTH & SAFETY

Anch: 3105 Lakeshore Dr. Ste 106A, 99517 907.222.2445 Fax: 222.0915 Fairbanks: 2400 College Road, 99709 907.452.5688 Fax: 452.5694 Juneau: 4402 Thane Road, 99801, 907.586.6813 Fax: 586.6819 info@nortechengr.com www.nortechengr.com

TARA M. RICHARDS

STAFF PROFESSIONAL I

EDUCATION

- B.S., Geophysical Engineering, Montana Tech of the University of Montana, 2006
- Minor: Hydrogeology
- Applicable Courses: Geology/Geophysics and Hydrogeology Field Courses, Subsurface Remediation, Groundwater Flow Modeling/Contaminant Transport, C and Matlab Programming

SKILLS AND CERTIFICATIONS

- HAZWOPER 40-hr. Hazardous Material Training Certificate, 2007 Current
- EPA/AHERA Building Inspector, Cert. No: TBI 24-11-149
- ADEC qualified field sampler
- Certificate of Training for gINT Geotechnical and Geo-environmental Software
- Experience with Aqtesolv for slug test and recovery test analysis
- Experience with Seismic Processing Workshop (SPW) in addition to other geophysical data processing software

EXPERIENCE AND QUALIFICATIONS

Tara M. Richards is a Staff Professional I at *NORTECH*, responsible for field analysis and reporting for contaminated sites work in Southeast Alaska. She has prior experience that includes field work, geotechnical investigations, and EPA regulatory supervision. Ms. Richards has worked as a hydrogeologist on a CERCLA site for a private engineering firm and has also managed an environmental testing laboratory in Juneau, specializing in both organic and inorganic analysis.

In addition, her areas of expertise include groundwater sampling using low-flow technology; soil sampling; borehole logging; installation of monitoring wells and development; aquifer characterization using a network of pressure transducers to monitor water levels, slug tests, and pumping tests; various field instrumentation; data reduction, database usage, and quality assurance; and finally data usage via statistical analysis and/or modeling.

At **NORTECH**, Ms. Richards has performed spill response and cleanup work in addition to completing training for and writing spill prevention control and countermeasure (SPCC) plans. She has executed and reported both Phase I and Phase II environmental property assessments and hazardous materials surveys. Finally, she is designing a soil remediation facility to service the Juneau, Alaska area.

