Juneau

MARINE PARK
rebuild



Community Meeting #2 *Alternatives*

May 24, 2023

Design Team

CBJ Parks & Rec

CBJ Docks & Harbors

Coffman Engineers

J.A. Brennan Associates


PND Engineers

HMS Estimating

Envision the Opportunities for Marine Park

Capture Vision of the Community

- Introduction
- Master Plan Process
- Re-cap of public meeting #1 and survey
- Final Vision Goals and Design Principles?
- Activation Ideas summary
- Breakout alternative workshop
- Share Out
- Next Steps



You are in the traditional homeland of the Tlingit, who have lived here since time immemorial.

LEFT: Late spiritual leader <u>Kaajaak</u>wtí (Dr. Walter A. Soboleff), a Tlingit of the Yéil (Raven) moiety, L'eeneidí (Dog Salmon) clan.

COURTESY OF SEALASKA HERITAGE INSTITUTE



Online Survey



nvite others to ad

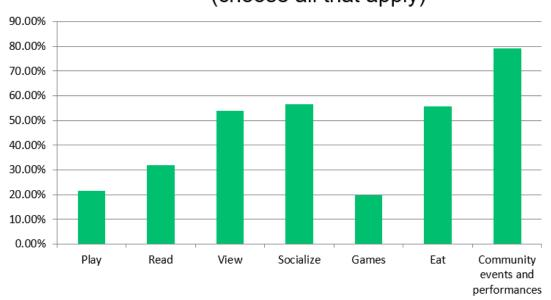
- Over 1100 people contributed highest survey participation
- Participants ages were well distributed w/ the majority being within 3 age groups 30-59.
- Majority of respondents lived in Downtown/Thane (25%) or Mendenhall Valley (28%)
- Majority of respondents used the park a few times a year (29%) with the next highest being weekly (21%)
- Majority of people use the park in the summer, followed by spring.
- Most patrons use the park in the afternoon or lunchtime.
- Majority of respondents wanted to see more events hosted at the park

Marine Park Master Plan

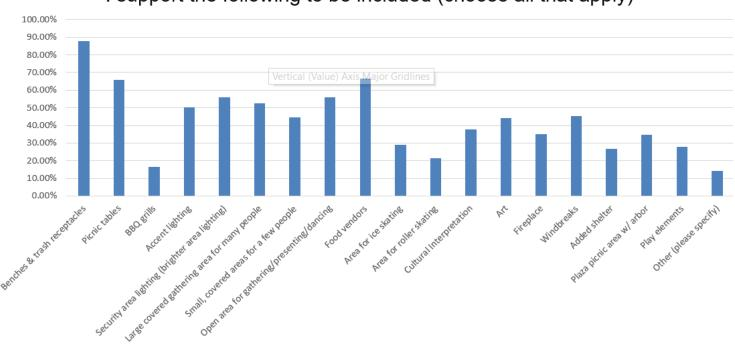
The City and Borough of Juneau (CBJ) Parks & Recreation Department, in collaboration with CBJ Docks & Harbors, is going through a master planning process to update the Marine Park Master Plan and would like your input. The following short survey will take less than 2 minutes and help direct the efforts to rebuild the park - Thank you for your time, input, and help with this.



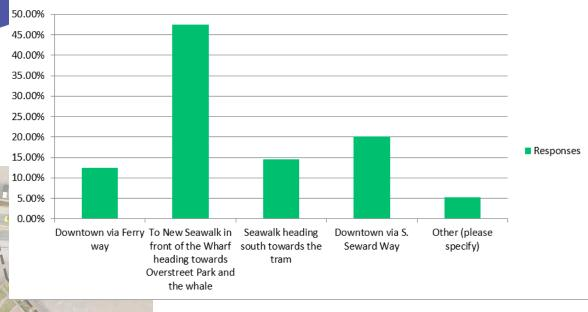
What do you wish you could do in Marine Park? (choose all that apply)



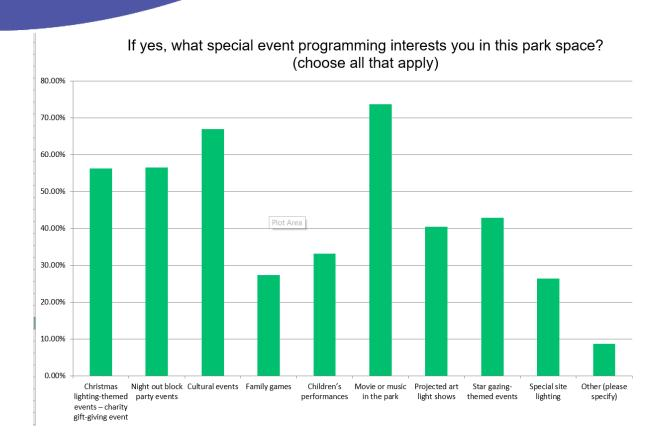
I support the following to be included (choose all that apply)



Which connections are more important for patrons of Marine Park?

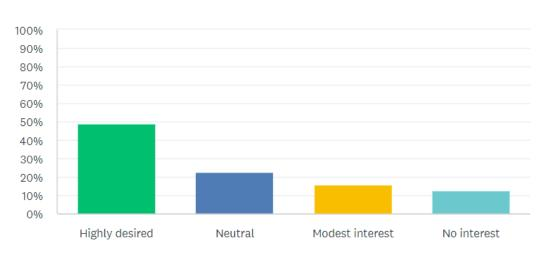







Select your agreement with the following statement: It is important to recognize and interpret cultural features in the park.

Answered: 1,083 Skipped: 19



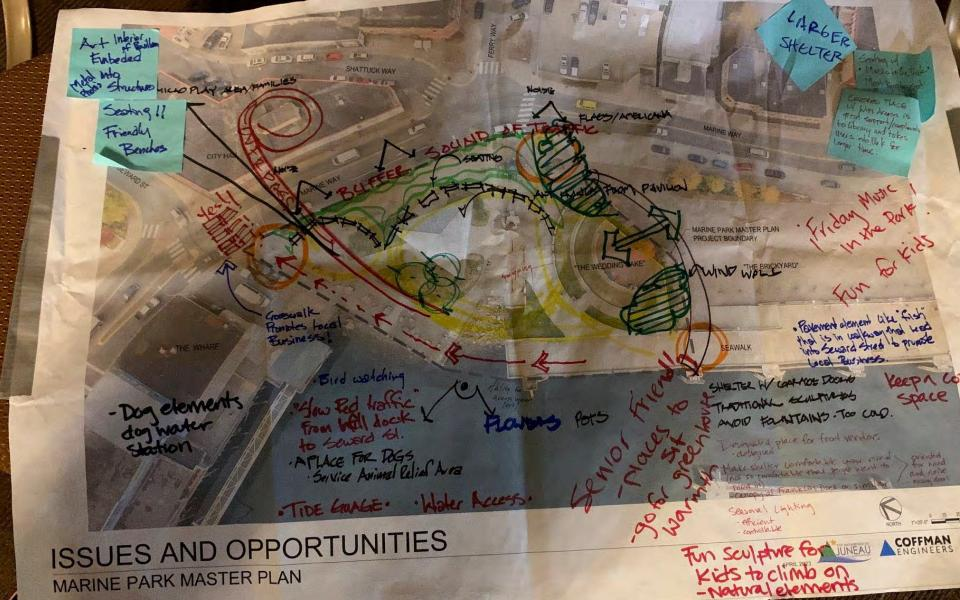


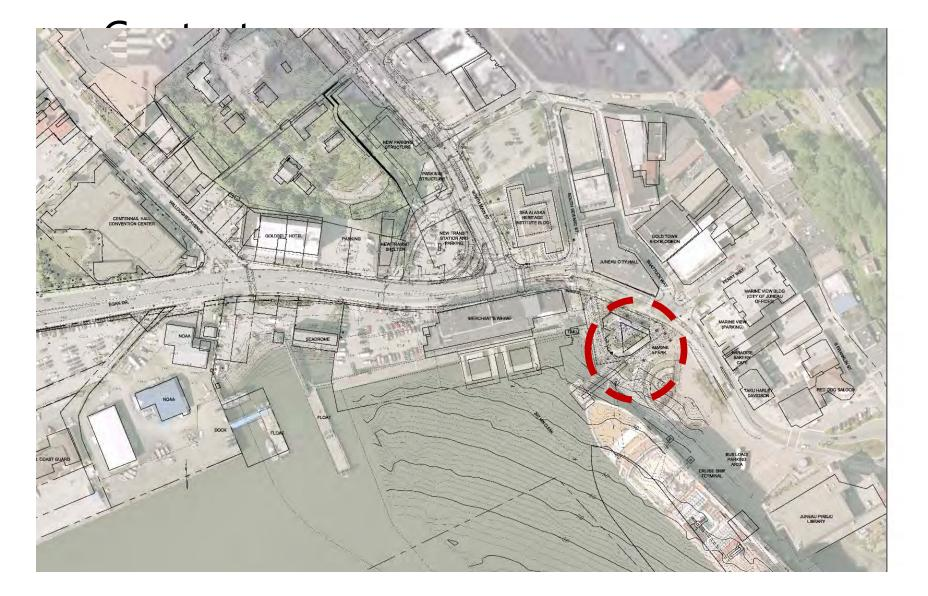












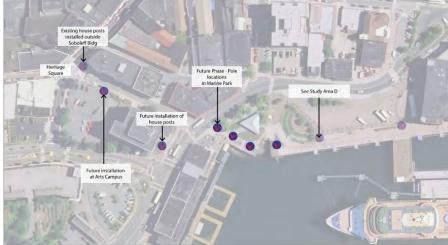
Existing conditions

- 1.3 Acre Park
- Adjacent CBJ tidelands
- Seawalk context and missing link
- Basic park amenities
- FEMA flood level elev. 26
- Traffic considerations
- Local and tourist use patterns
- Seasonal use



Totem Pole Trail Plan

KOOTÉEYA DEIYI Study Area A









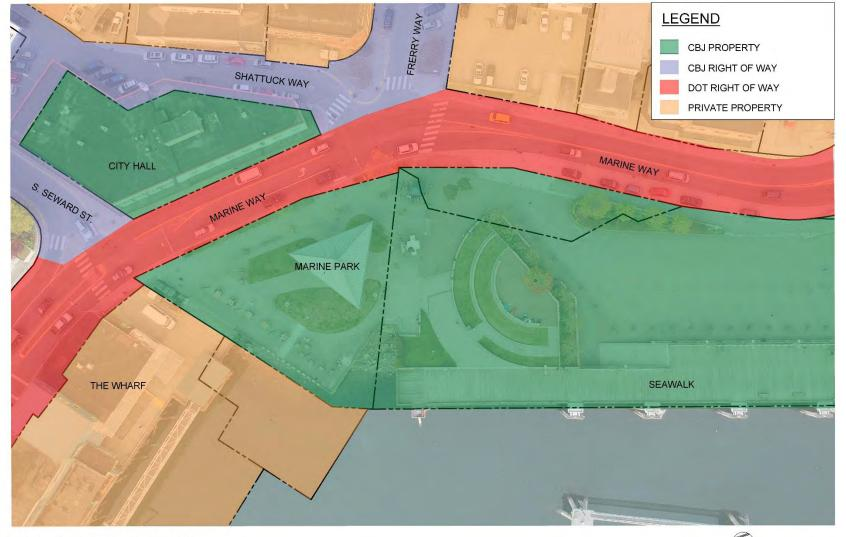




ISSUES AND OPPORTUNITIES



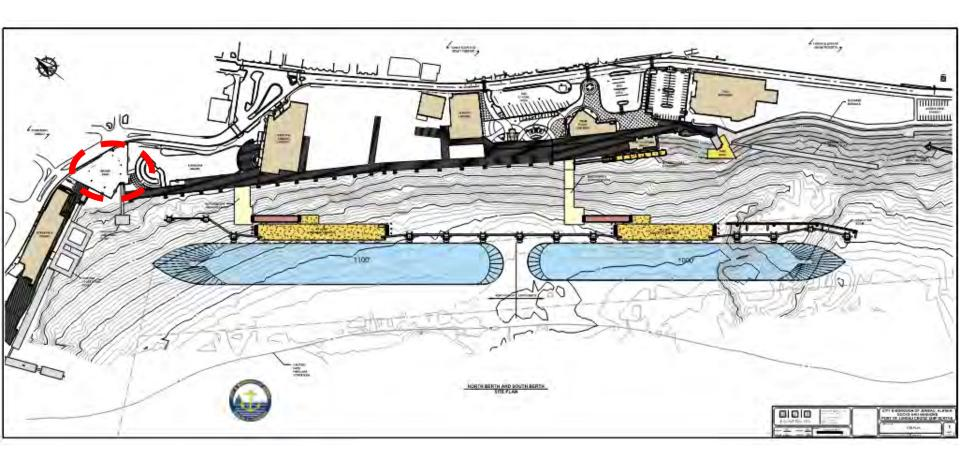




LAND OWNERSHIP

APRIL 2023





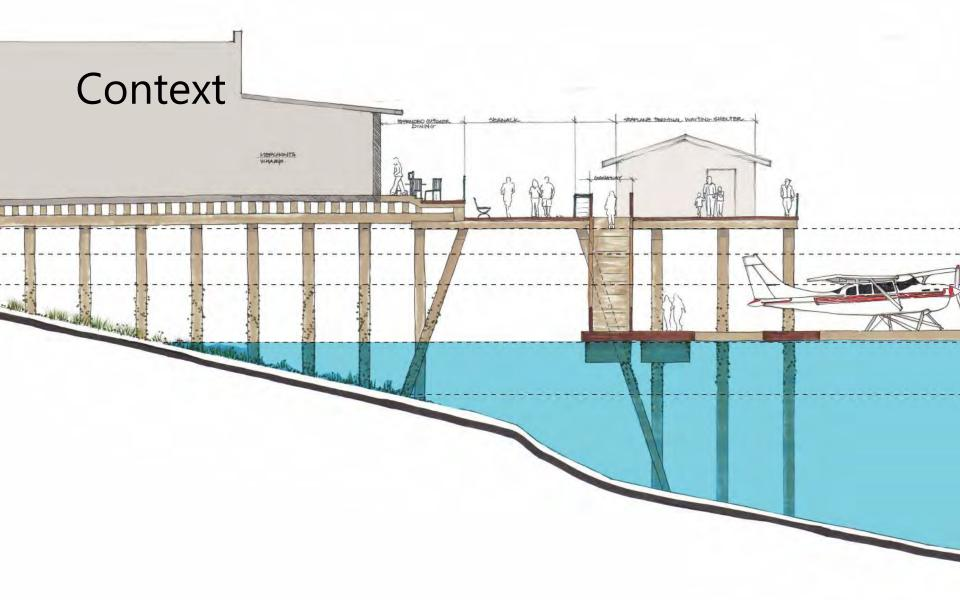










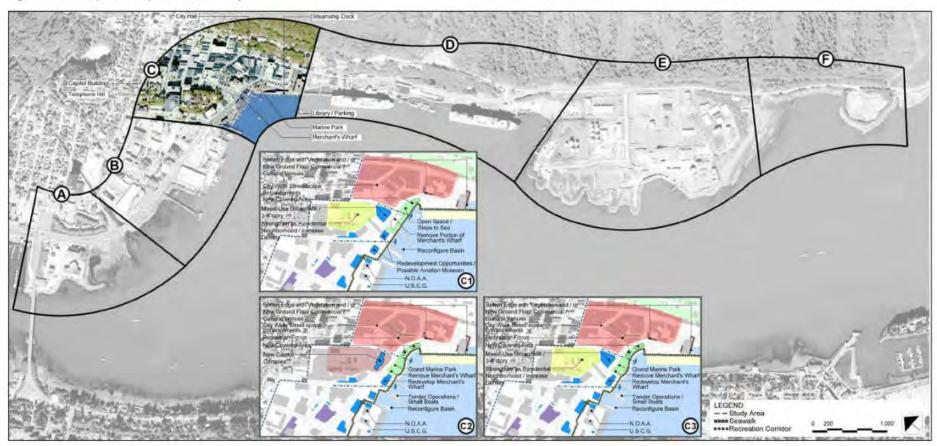








Figure 24: Area C (Downtown) Alternative Concepts



How Blueprint Downtown Relates to Other Plans

Policy Plans

Implementation Actions

COMPREHENSIVE PLANS give broad, overall policy direction.

2013 CBJ Comprehensive Plan

City and FUNCTIONAL PLANS give specific direction for a topic. Borough of Juneau Functional Plans Adopted by Ordinance: Functional Plans Adopted by Resolution: **Municipal Code** 2009 Juneau 2014 CBJ Transit Action & Implementation Development Plan Implementation 2016 Housing Transportation Plan Action Plan Capital Improvement 2018 Juneau 2019 Parks and **Projects** Renewable Energy Recreation Master Strategy AREA-SPECIFIC PLANS give specific direction for an area. Area Specific Plans Adopted by Ordinance: Policies guide the 1981 Downtown 1992 Watershed 1994 Last Chance 1994 Watershed Control and Assembly and Wellhead Protection Program **Boards** and Historic District Control Program -Basin Land Gold Creek Source Commissions on Land Use 2010 Downtown **Decisions** 1997 Chapter 6 of the 2004 Long Range 2012 Chapter 5 of the Parking Management West Douglas Waterfront Plan Willoughby District Plan 2015 Auke Bay 2017 Lemon Creek Blueprint Downtown Area Plan Area Plan FIGURE 1

MARINE PARK

Amenities: Public rental pavilion, benches, electrical outlets, benches, picnic tables

Description:

- Located at the downtown waterfront, Marine Park consists of a pavilion, benches and picnic tables
- Part of a larger complex that extends along the cruise ship docks and would connect to a future Seawalk extension
- The park was previously programmed during the summer months, and is used by for passive recreation and picnicking
- Food vendors operate in the park seasonally

Opportunities:

- Marine Park is the hub of the Seawalk, and the intersection of Seward Street and the waterfront:
- Full park master planning process
- The purpose of this park should be to serve as a waterfront "town square"

- Appropriate uses promote the park's function as a gathering space for local residents, as well as visitors
- Commercial use should be evaluated for applicability and rates and space for public performances, and events should be revived
- Improve connection to Seward Street
- Park master planning should incorporate CPTED principles, Main Street and Placemaking
- Physical spaces can be planned to be safe and welcoming
- Space for performances and events
- Master plan should identify opportunities for programming and steps to accomplish
- Evaluate commercial uses, and manage to minimize footprint and impacts
- Wi-Fi access designed to avoid clustering of people and impeding flow of park uses and pedestrians

MAP 17



Photo Credit: Patrick McGonegal

Visioning for Marine Park

Developing a new public space in the heart of Juneau.

The vision for Marine Park is a dynamic, activated, and safe space that welcomes residents and visitors.

Located at the heart of Alaska's capital city provide access to the area's natural beauty, arts, and culture.

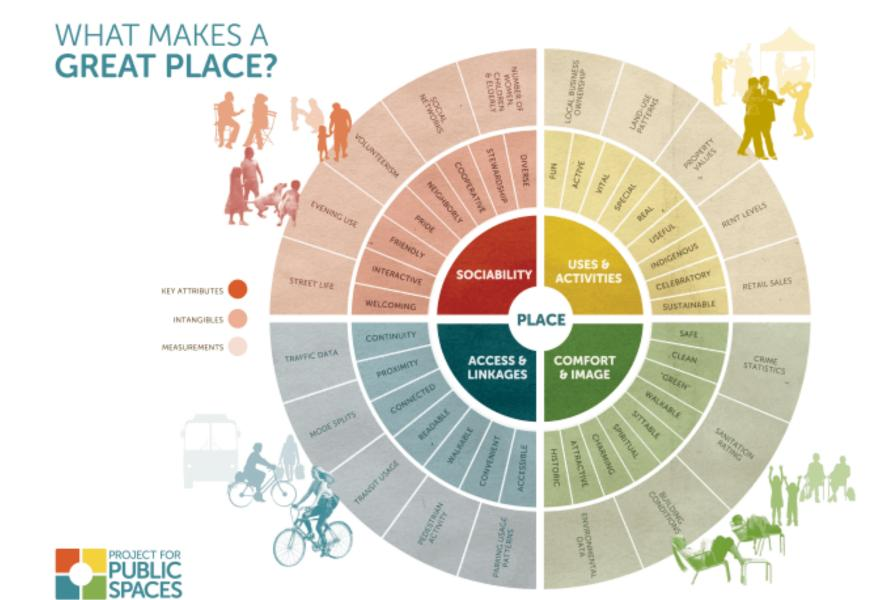
Design Principles

Marine Park should...

- Create a central town square on Juneau's waterfront
- Build flexibility into the space to provide for a variety of events
- Express the unique character and culture of Juneau
- Maximize safety and visibility of the site
- Foster fun and creative, uses at the site for recreation and cultural events
- Design for all seasons and prioritize local use, while enhancing tourism.

Marine Park should...


- Create a design that activates a space for all age groups
- Enhance and improve the connection to downtown and existing and future development adjacent to the site
- Connect green spaces from this park to other surrounding open spaces
- Explore arts and cultural integration







Park Access



Park Access








Iconic placemaking – celebrate Juneau


































Focused Play Dot





























Art Projection Lighting







Activity list

Recreation activities (PLAY)

- Overlooks
- Children's play features
- Picnic tables
- Community events/ plaza
- Market space
- Performance venue
- Games like ping pong, chess
- Pet relief

Gathering nodes (MEET)

- Amphitheatre
- Gathering plaza
- Picnic / events shelter
- Food vendors
- Fireplace

Edges

- Landscaped buffers
- Art walls
- Railings

Focal Points

- Totems (3)
- Sculptural focal point
- Lighting
- Christmas tree
- Art

Connections

- Seawalk
- Wayfinding
- Interpretive Signage
- Street crossings
- Bike
 Connectivity
- Adjacent property connections

Spatial Organization and Scale







Elements Common to all Alternatives

- Activated space
- All season use
- A place for music and performance
- Food carts
- Lots of seating
- Lighting
- Totems / art
- Wind Breaks
- Landscaping
- Great pedestrian circulation
- Removal of existing shelter
- Fireplace

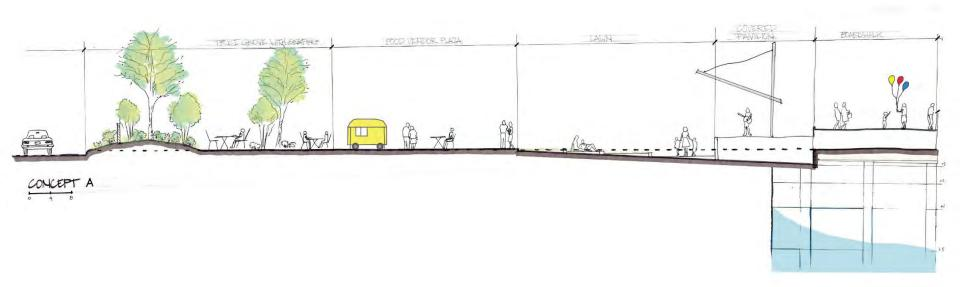
Options Explored

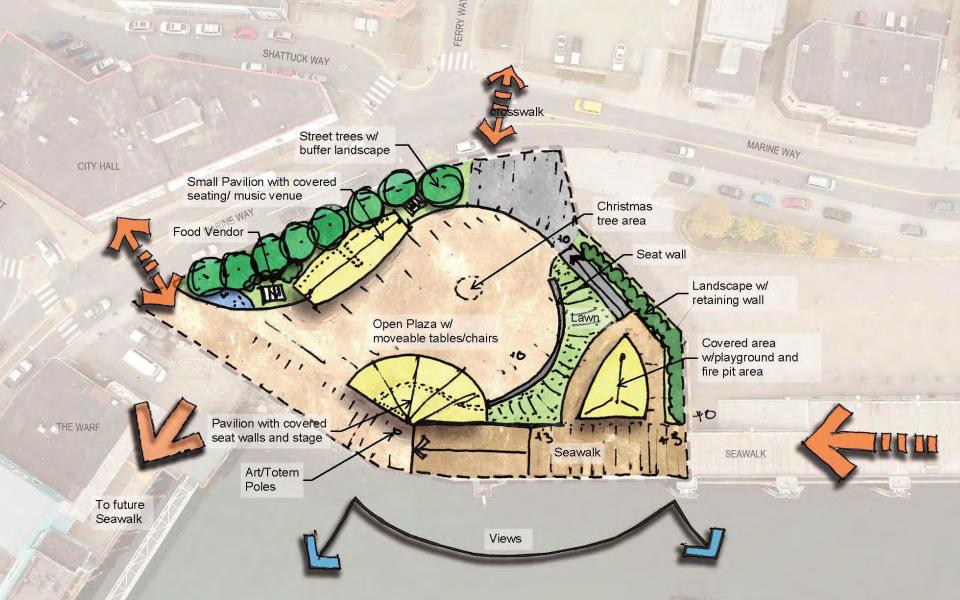
- Size and location of shelter
- Number of shelters
- Circulation options
- Scale of spaces
- Location of stage
- Location of food carts
- Grade changes
- Extent of landscaped buffer
- Views
- Connection to brickyard (bus parking plaza)

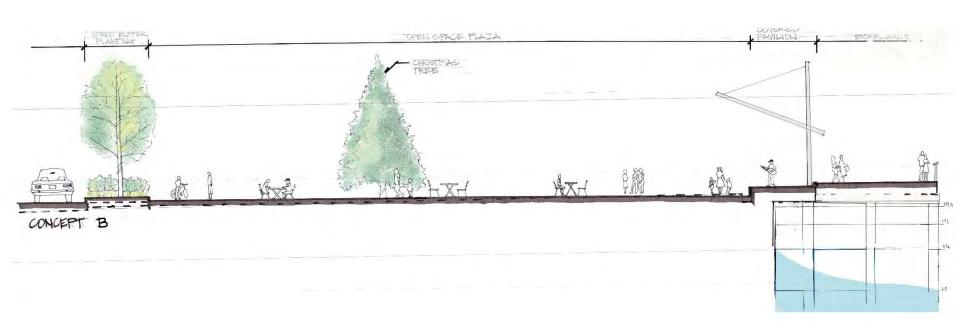






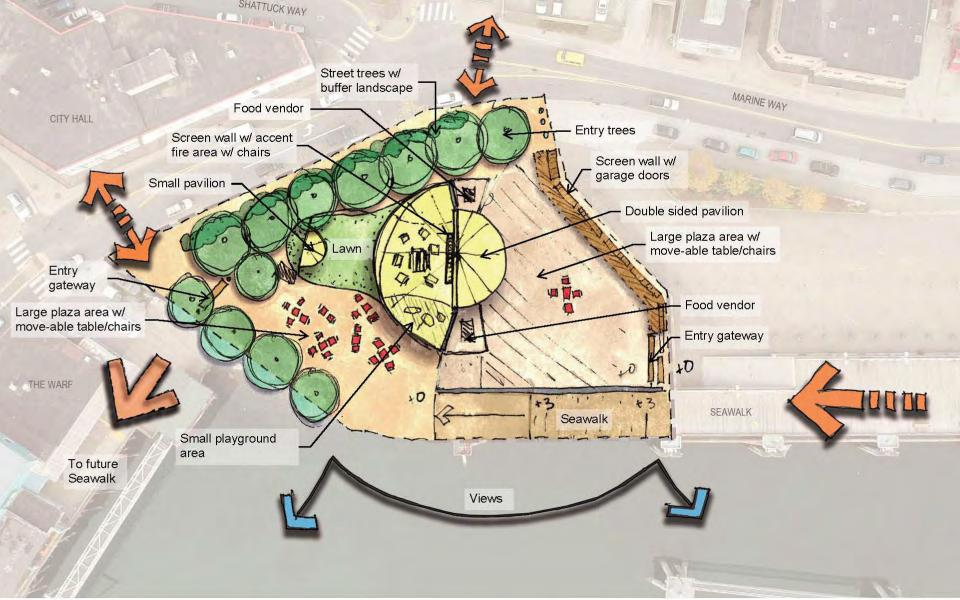


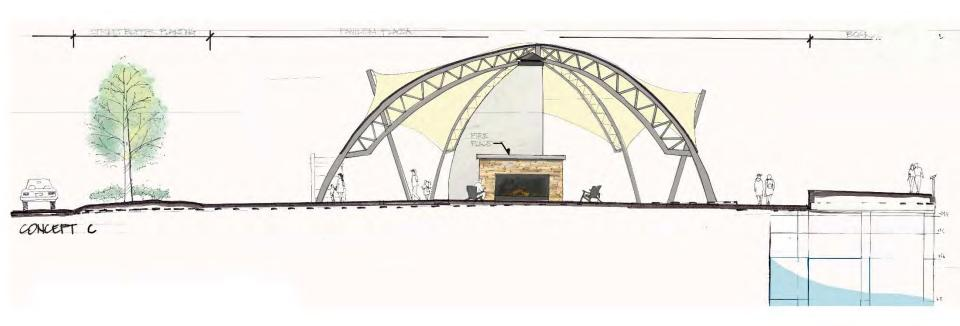




Sections

Scale- 1/4"=1"






Sections

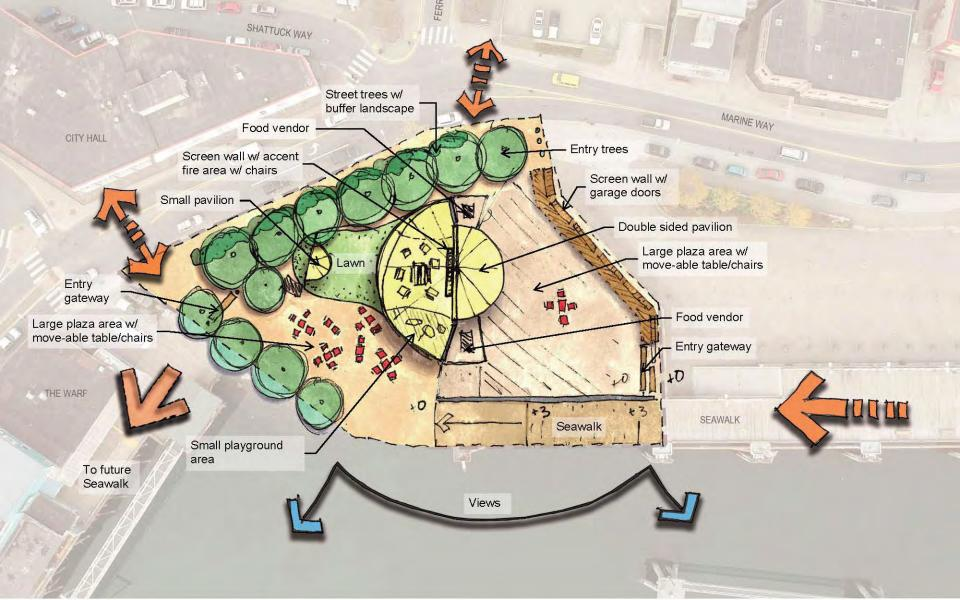
Scale- 1/4"=1'

Breakout Session

- 30-minute alternative design workshop
- We will return to large group for share-out and discussion after breakout







Project website & Next Steps

Website

https://juneau.org/parks-recreation/project-list/entry/92856

Email comments to Parks.Rec@juneau.gov




NEXT STEPS

Completion of master plan Park implementation

Email comments to Parks.Rec@juneau.gov

Thank you!



ISSUES AND OPPORTUNITIES



